Revised: 3 May 2024

ORIGINAL ARTICLE

The spatial extent of Walleye and Lake Sturgeon spawning migrations below a dam in the lower Black Sturgeon River, Lake Superior

Kerri Kosziwka^{1,2} | Steven J. Cooke¹ | Karen E. Smokorowski³ | Friedrich Fischer⁴ | Erin S. Dunlop⁵ | Michael D. Rennie^{6,7} | Thomas C. Pratt³

¹Fish Ecology and Conservation Physiology Laboratory, Department of Biology and Institute of Environmental and Interdisciplinary Science, Carleton University, Ottawa, Ontario, Canada

²Ecosystems and Oceans Science, Fisheries and Oceans Canada, Ottawa, Ontario, Canada

³Great Lakes Laboratory for Fisheries and Aquatic Sciences, Fisheries and Oceans Canada. Sault Ste. Marie. Ontario. Canada

⁴Upper Great Lakes Management Unit – Lake Superior, Ontario Ministry of Natural Resources and Forestry, Thunder Bay, Ontario, Canada

⁵Aquatic Research and Monitoring Section, Ontario Ministry of Natural Resources and Forestry, Peterborough, Ontario, Canada

⁶Community Ecology & Energetics Lab, Department of Biology, Lakehead University, Thunder Bay, Ontario, Canada

⁷IISD Experimental Lakes Area, Winnipeg, Manitoba, Canada

Correspondence

Thomas C. Pratt, Great Lakes Laboratory for Fisheries and Aquatic Sciences, Fisheries and Oceans Canada, 1219 Queen Street East, Sault Ste. Marie, Ontario, Canada. Email: thomas.pratt@dfo-mpo.gc.ca

Funding information Canada-Ontario Agreement; Fisheries and Oceans Canada

Abstract

In the Laurentian Great Lakes, the issue of barrier removal is complicated by the presence of non-native species below barriers. A fish tracking study was conducted to guide efforts for barrier remediation decisions for the restoration of fish populations with a focus on Walleye (Scander vitreus) and Lake Sturgeon (Acipenser fulvescens) in the Black Sturgeon River, a river system fragmented by a dam which blocks access of fishes to the majority of a large, otherwise barrier-free watershed. Data from 3 years of spawning migrations (2018-2020) indicated that the Walleye population in Black Bay likely consists of both river (65%) and lake spawners (27%), with the remaining individuals spawning in the bay or river in different years. Walleye and Lake Sturgeon showed consistent differences in the extent to which individuals migrated upstream in the river during the spawning season, despite expectations that both species would spawn at the base of the dam when prevented from further migration. The dam was presumably a barrier to migration for Lake Sturgeon, as nearly all Lake Sturgeon that entered the river migrated to the base of the dam. In contrast, few Walleye entering the river during the spawning season migrated to the dam annually. These findings suggest that Walleye and Lake Sturgeon may not benefit equally, at least in the short term, from barrier remediation or dam removal.

KEYWORDS

Acipenseridae, biotelemetry, dams, fish passage, Percidae, spawning migrations

This is an open access article under the terms of the Creative Commons Attribution-NonCommercial License, which permits use, distribution and reproduction in any medium, provided the original work is properly cited and is not used for commercial purposes. © 2024 His Majesty the King in Right of Canada and The Author(s). *Ecology of Freshwater Fish* published by John Wiley & Sons Ltd. Reproduced with the

Ecol Freshw Fish. 2024;33:e12792. https://doi.org/10.1111/eff.12792

permission of the Minister of Fisheries and Oceans.

Ecology of FRESHWATER FISH 1 | INTRODUCTION

WILEY-

Migratory freshwater fishes are disproportionally threatened globally in comparison with other vertebrates, with populations exhibiting, on average, a 76% decline in abundance since 1970 (Deinet et al., 2020). In the Laurentian Great Lakes (hereafter the Great Lakes), watersheds were systematically dammed and logged during European colonization at the same time fish populations were being relentlessly exploited; by the early 20th century the combination of habitat loss and overexploitation had devastated fish stocks across the Great Lakes (Christie, 1974; Kelso et al., 1996; Lawrie & Rahrer, 1973). In turn, a third main stressor, the invasive Sea Lamprey (Petromyzon marinus), invaded the lakes Erie, Huron, Michigan and Superior in the 1920s and within a couple of decades had further reduced native fish populations to the point where invasive species were able to take advantage of disrupted food webs and become firmly established (Christie, 1974; Muir et al., 2012). These changes happened later and were more muted in Lake Superior, the largest and deepest Great Lake, likely due to its remoteness and mismatches of Lake Superior's physicochemical characteristics with the physiological requirements of most aquatic invasive species (Grigorovich et al., 2003; Lawrie, 1978).

After years of sustained management efforts, fish populations in Lake Superior are generally considered healthy, except for migratory species that require access to tributary habitats during the spawning season (Ebener & Pratt, 2021; ECCC & USEPA, 2022). Specifically, Walleye (Sander vitreus) and Lake Sturgeon (Acipenser fulvescens), both of which are observed to migrate upstream to spawn, remain below recovery targets despite having had species-specific recovery plans developed 20 years ago (Auer, 2003; Hoff, 2003). Lake Superior Walleve and Lake Sturgeon populations declined from historical levels due to overexploitation, alteration of spawning habitats and pollution (Bruch et al., 2016; Harkness & Dymond, 1961; Schneider & Leach, 1977). While several Walleye populations in the Great Lakes basin, including the St. Louis River population in western Lake Superior, are selfsustaining and fully recovered (Matley et al., 2020; Olson et al., 2016), most populations in Lake Superior remain below historical levels (ECCC & USEPA, 2022). Conversely, few Great Lakes' Lake Sturgeon populations are considered recovered (Bruch et al., 2016), and only two of the 21 historic Lake Sturgeon populations in Lake Superior meet the criteria for recovery identified in the Auer (2003) lake-wide recovery plan (ECCC & USEPA, 2022). One factor potentially affecting both Walleye and Lake Sturgeon recovery is the presence of dams that can directly eliminate or change historic spawning habitats, block access to said habitat and influence flow regimes affecting egg and larval production (Haxton & Findlay, 2008; Haxton, Friday, et al., 2014; Kerr et al., 2010; Schneider & Leach, 1977).

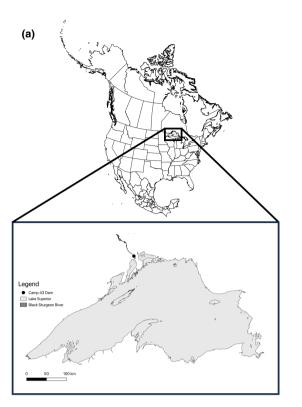
Options to facilitate fish access above dams by providing passage, either via a fishway or through dam removal, are increasingly considered for the restoration of migratory fishes impacted by anthropogenic barriers (Kemp & O'Hanley, 2010; Thieme et al., 2023). Achieving consensus on a dam removal is rarely a simple process, especially in the Great Lakes basin, where restoring unrestricted access

to native fishes in tributaries long disconnected from the Great Lakes by barriers could also result in new access and opportunities for the invasive Sea Lamprey and naturalized Pacific salmonids, resulting in a 'connectivity conundrum' (Walter et al., 2021; Zielinski et al., 2020).

Data to inform conflicts that arise due to the connectivity conundrum are generally lacking at most locations of interest within the Great Lakes. One such location, the Camp 43 Dam, is located 17 river kilometres (rkm) upstream from the mouth of the Black Sturgeon River, on Black Bay, Lake Superior (Figure 1). The dam, completed in 1960 to facilitate logging activities, was modified to restrict Sea Lamprey access in 1966, and now primarily serves as a barrier to invasive species (Bobrowicz, 2010; Horns et al., 2003). There is an additional ~80 mainstem rkm above the dam, including a number of lakes where there are small extant Walleye and Lake Sturgeon populations; genetic analyses indicate that both the upper watershed Walleye and Lake Sturgeon populations were once one contiguous population with the fish below the barrier (Garner et al., 2013; Wilson et al., 2007, 2022). Black Bay had one of the largest populations of Walleve in Lake Superior, which supported important commercial and recreational fisheries before its collapse in the late 1960s (Bobrowicz, 2010; Mclaughlin et al., 2013; Schneider & Leach, 1977; Wilson et al., 2007). While there is no consensus among stakeholders, several potential factors were implicated in the collapse, including overharvesting, habitat degradation and disruption from logging drives, age-0 predation by invasive Rainbow Smelt (Osmerus mordax), as well as restricted access to historical upstream spawning sites after the construction of the Camp 43 Dam. The status of the Black Bay Lake Sturgeon population has received less attention than the Walleye population, although the population is small and was estimated to have less than 100 spawners in both 2003 and 2004 below the Camp 43 Dam (Friday, 2004). The premise that the Lake Sturgeon population is small was recently corroborated by the determination of a low effective population size $(N_{2} = 48 [38 - 59])$; Wilson et al., 2022). The Black Bay Lake Sturgeon population is genetically distinct from the next nearest Lake Sturgeon population in the Kaministiguia River (Welsh et al., 2008; Wilson et al., 2022), meaning that recovery will likely need to come from increased production within the Black Sturgeon River system. Lake Sturgeon are believed to have been historically abundant, as commercial harvest records from Black Bay were the highest on Lake Superior (Goodier, 1982).

The Camp 43 Dam underwent emergency repairs to reduce the risk of catastrophic failure in 2020, which abruptly ended a sometimes contentious, decade long process on how to best rehabilitate native fish such as Walleye and Lake Sturgeon while maintaining control of invasive species (Mclaughlin et al., 2013). Local stakeholders remain invested in the process, and there remains interest by some stakeholders and rights holders in providing fish passage at the Camp 43 Dam to enable the recovery of these two native species. Conversely, there remains equal concern by other stakeholders in limiting Sea Lamprey and non-native salmonid access to the upper part of the watershed. Insight on spawning movements below the Camp 43 Dam of the two species of principal interest, Walleye and Lake Sturgeon, will be useful in informing any future decisions about increased connectivity in the watershed, as there remains considerable uncertainty, particularly for

3 of 15



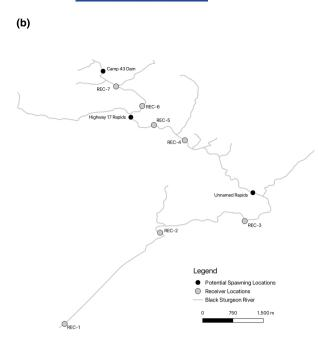


FIGURE 1 (a) Map of North America (top panel) identifying the location of Lake Superior (bottom panel). The location of the Black Sturgeon River and Camp 43 Dam are noted on Lake Superior; (b) the lower Black Sturgeon River, with the Camp 43 Dam indicated by a black circle. Acoustic telemetry receiver locations are indicated by grey circles and labelled (e.g. 'REC-1'). The river mouth is at the REC-1 location and potential spawning locations are indicated by black circles and labelled (e.g. Unnamed Rapids). GIS data for each feature were provided by Statistics Canada and the United States Census Bureau (North America), NOAA (Lake Superior) and by the DFO Sea Lamprey Control Centre (Black Sturgeon River) and the MNRF (Receiver Locations). Map created in QGIS.

Walleye, about the potential benefits of barrier remediation. Walleye populations demonstrate multiple migratory life-history strategies, and can spawn in both rivers and lakes (Bozek et al., 2011). There remains uncertainty whether the historic or contemporary Black Bay Walleye population are shoal (lake) or river spawners, or are comprised of a metapopulation that demonstrates both spawning strategies (Furlong et al., 2006; Garner et al., 2013; Ryder, 1968). Conversely, Lake Sturgeon are exclusively river spawners and almost always migrate to the first insuperable barrier (Ecclestone et al., 2020). When prevented from further migration, Lake Sturgeon will spawn at the base of dams that pose an impassable barrier and prevent access to historic spawning grounds (Auer, 1996; Dumont et al., 2011; Peterson et al., 2007; Thiem et al., 2013).

An improved understanding of the movement ecology of spawning Walleye and Lake Sturgeon within the Black Sturgeon River will help address some of the uncertainties around the trade-offs with barrier remediation, and provide a basis for sound management decisions. To that end, we were specifically interested in identifying whether the Black Bay Walleye population consisted of exclusively river spawning individuals, as suggested by recent information (Bobrowicz, 2010; Furlong et al., 2006), or if the majority of the population still spawned in the bay as was originally hypothesized by Ryder (1968). We are also interested in whether Walleye showed fidelity to those spawning locations across years, and whether the location of tagging had any effect on observed migratory behaviour. Additionally, we desired to know the spatial extent of Walleye and Lake Sturgeon spawning movement up the Black Sturgeon River below the Camp 43 dam to determine potential spawning locations and, ultimately, whether the dam was a barrier to spawning movement for either species.

The broad objective of this study was to quantify spawning movements for Walleye and Lake Sturgeon in Black Bay and the lower Black Sturgeon River below the Camp 43 Dam using data from individuals implanted with acoustic transmitters over a 3 year period. Specifically, we aimed to (1) determine the proportion of the tagged Walleye population in Black Bay utilizing the Black Bay or the lower Black Sturgeon River as spawning habitat, and (2) whether those individuals demonstrated spawning site fidelity. Walleye were captured and tagged during the spawning season in both the Black Sturgeon River and Black Bay, so we also (3) determined whether their location of tagging influenced their spawning location. For those individuals that migrated into the lower Black Sturgeon River during the spawning season, we additionally (4) determined the spatial extent of Walleye and Lake Sturgeon migration in the lower Black Sturgeon River and (5) consistency of the extent of those spawning movements to infer spawning location.

2 | MATERIALS AND METHODS

2.1 | Study site

The Black Sturgeon River empties into Black Bay, a 60,000ha embayment located in northwestern Lake Superior (Figure 1). The northern third of the bay provides a productive habitat for coolwater adapted species such as Walleye and Lake Sturgeon. Based on visual observations during their respective spawning seasons, the Camp 43 Dam location is identified as a potential spawning site for Lake Sturgeon, while the Camp 43 Dam and two sets of rapids are identified as potential spawning locations for Walleye (Figure 1). The first set of rapids is located at the Highway 17 highway bridge (Highway 17 Rapids) and the second set of rapids (Unnamed Rapids) is located closer to Black Bay.

2.2 | Walleye and Lake sturgeon acoustic tagging

A total of 139 Walleye were tagged in Black Bay (n=79) and the Black Sturgeon River (n=60) from 2016 to 2018 and were present during at least one spawning period from 2018 to 2020 (Table 1). Additional Walleye were tagged over the years as part of a broader Black Bay Walleye Acoustic Telemetry (BBWAT) project, but many of these fish were not in the telemetry array during the spawning period for the years assessed in this project and thus were not included. Adult Walleye were captured using various sampling methods (i.e. trap nets, electrofishing, short set gill nets and angling) from either the Black Sturgeon River or various other locations around Black Bay almost entirely during the spring shortly after spawning season (Appendix A). It was not possible to capture enough individuals in suitable physiological condition for tagging outside of this time period when they are concentrated in shallow, warm areas post-spawning, as the majority of the fish disperse widely into deeper parts of Black Bay for the remainder of the year (Mckee et al., 2022). All fish were measured for total length, and the second dorsal spine was clipped for age and growth analysis. In 2016, fish were anesthetized with clove oil (60 mg clove oil/L water), while in 2017 and 2018 electric fish handling gloves (32–39 V, 4–25 mA; Smith-Root, Vancouver, WA) were used for anaesthetization before surgery. Fish were placed in a padded trough, where a small incision was made on the ventral side posterior to the pelvic girdle. Acoustic transmitter tags were

then surgically implanted into the coelomic cavity of the fish while onshore, near capture locations. Three tag types, including (a) 167 Vemco V16-4X tags, 2435 days projected battery life, nominal delay 120s with random transmission intervals between 60 and 180s; (b) 15 Vemco V16TP-4X tags, 2305 days projected battery life, nominal delay 120s with random transmission intervals between 60 and 180s and (c) 10 Vemco V13-1X tags, 904 days projected battery life, nominal delay 180s with random transmission intervals between 120 and 240s, were used in the study. The incision was closed with three sutures (polydioxanone absorbable monofilament; Ethicon, Somerville, NJ), and all fish were tagged with an external anchor tag (Floy Manufacturing) and released at their capture sites.

In May 2016, 20 Lake Sturgeon were captured in northern Black Bay by Fisheries and Oceans Canada (DFO) between Scimming Island, and the mouths of the Wolf and Black Sturgeon rivers, and tagged with acoustic transmitters. Sub-adult or adult Lake Sturgeon with total lengths greater than 1000 mm were the preferred size range for capture. Gill nets with mesh sizes of 20.3, 25.4, 30.5 and 35.6 cm (8, 10, 12 and 14 in; stretched bar measure) were set between 4 and 15 m depths for approximately 24 h. Fish were removed from the live well and placed with their ventral side up, inducing a state of tonic immobility (Cooke et al., 2013). Total length, weight, fork length and girth measurements were taken, as well as a fin segment from the left pectoral fin ray for age analysis. All individuals were tagged with an external Floy-style spaghetti tag, inserted on the left-hand side below the dorsal fin, and an 11mm PIT tag, applied below the third dorsal scute. A subcutaneous lidocaine (2 mg/kg) injection at the site of the incision was given to numb the area. Acoustic transmitter tags (Vemco Model V16-4X: 3393 days projected battery life, nominal delay 180 s with random transmission intervals between 120 and 240s) were surgically implanted by making an approximately 25 mm incision left of the mid-lateral line. The transmitter was inserted, and the incision was closed with 2-4 sutures. Fish were then returned to a live well for recovery and were later released near their capture location. These 20 fish were aged by drying fin rays prior to sectioning, and using a Buehler IsoMet low-speed saw to cut a 0.3 mm section. Digital imaging software was used to amplify the fin ray section to estimate the number of annuli. Age was interpreted by two experienced biologists who independently assessed both fin ray sections and decided on the most likely age.

In addition to the Lake Sturgeon tagged by DFO, from May 2015 to 2017, the Ontario Ministry of Natural Resources and Forestry

TABLE 1Number and fate of Walleye fitted with acoustic transmitters from the Black Sturgeon River and Black Bay. Captures in 2016,2017 and 2018, as well as the number of fish alive to participate in a spawning run, are shown. Note the fish captured and tagged in 2018were not included in the analysis that year.

	2016				2017				2018		
Capture location	# tagged	# alive 2018	# alive 2019	#alive 2020	# tagged	# alive 2018	# alive 2019	# alive 2020	# tagged	# alive 2019	# alive 2020
Black Sturgeon River	38	28	24	23	22	18	13	9	16	14	10
Black Bay	56	32	27	22	39	32	31	29	21	15	13

(MNRF) tagged 11 (3 in 2015, 5 in 2016 and 3 in 2017) Lake Sturgeon in the Black Sturgeon River downstream of the Camp 43 Dam and released them at a known staging location approximately 5 rkm upstream of the barrier. These individuals ultimately migrated back down below the Camp 43 Dam after tagging and were therefore able to be included in the analysis. Gill nets with mesh sizes between 20.3 and 30.5 cm (8 to 12 in) were set overnight at depths less than 4 m as per Haxton, Whelan, et al. (2014). Total length, sex and weight (to the nearest 100g) were recorded, and a PIT tag was inserted beneath the third dorsal scute for each fish. All individuals of sufficient size for transmitter implementation were placed in a large, covered tank and transported a short distance to an upstream landing for processing. MS-222 (tricaine methanesulphonate) was used to anesthetize the Lake Sturgeon for surgery. A small incision in the body wall proximal to the midline was made, and an acoustic transmitter tag (Vemco Model V16-4X) was implanted. The incision was closed using gut suture material (size 4-0), and individuals were placed in a tank with fresh water and an aerator for recovery. All fish tagged by the MNRF had estimated tag battery lives of 2883 days, except two fish tagged in 2017 with an expected tag life of 1549 days. Other details on these transmitters (e.g. ping rate) are not known.

2.3 | Acoustic receiver deployment and retrieval

Walleye and Lake Sturgeon in the Black Sturgeon River were detected on omnidirectional acoustic receivers (VR2W. 69kHz: Innovasea) deployed as part of the Great Lakes Acoustic Telemetry Observation System (GLATOS) BBWAT Project. Established by the Great Lakes Fishery Commission, GLATOS uses a network of acoustic telemetry data from various researchers to aid in the understanding of fish movement ecology and to help inform management decisions (Krueger et al., 2018). Receivers were deployed between 2017 and 2020 in a gated design to determine fish movement along a potential migratory route in the river (Heupel et al., 2006). River receivers were named sequentially, with REC-1 at the river mouth and REC-7 at the Camp 43 Dam, with receivers numbered in sequence (Figure 1). Additional receivers were located in Black Bay (2016-2020) as part of a broader Walleye movement study (McKee et al., 2022); data from these receivers were used to determine whether tagged individuals were in the bay and thus available for potential migration into the river in any given year or were unavailable due to probable mortality or emigration from Black Bay.

In 2017, two receivers were deployed in the Black Sturgeon River: REC-1 at the river mouth and REC-7 downstream of the Camp 43 Dam. In 2018, three additional receivers were deployed (REC-2, REC-3 and REC-4) to further delineate migration extent in the river. In 2019, REC-6 was added, upstream of the Highway 17 Rapids. Finally, in 2020, REC-5 was deployed upstream of REC-4 (Figure 1). Receivers were deployed with an anchor and float and were suspended ~1m from the bottom, at depths between 2 to 6m. Receivers that were initially deployed in spring 2017 had a short gap (a couple of days to a week, but not during the spawning run for either species of interest) FRESHWATER FISH -WILEY-

between recoveries and subsequent deployments as the receivers were removed, downloaded and serviced away from the field site. Since the deployments in 2018, there were consistent detections as receivers were recovered and replaced with new receivers at the same site on the same day.

2.4 | Number of fish available for annual spawning migration

It was necessary to determine the number of Walleye and Lake Sturgeon alive and available to spawn annually, as fish were tagged over multiple years and some fish likely died after surgery, were removed (i.e. via natural or human-induced mortality), or emigrated from the study area. If tagged Walleye or Lake Sturgeon were never detected after surgery on a BBWAT receiver, they were removed from the dataset and considered probable mortalities or having emigrated from the array. For each year, additional potential mortalities or emigrants were determined if a fish had their last detection on a BBWAT receiver prior to the spawning season (i.e. April of a given year for Walleye and May of a given year for Lake Sturgeon) and were not detected again.

2.5 | Data filtering

Detection range testing of receivers in the BBWAT array was conducted near Bent Island in Black Bay in 2017 and at REC-7 in 2018. Detection ranges for REC-7 in the Black Sturgeon River near the Camp 43 Dam were 97% at 150 m and 81% at 185 m respectively. The REC-1 receiver is located at the mouth of the Black Sturgeon River where conditions are likely more similar to receivers within Black Bay. At Bent Island in Black Bay, the detection range was 91% at 750m. As such, based on the positioning of REC-1 at the mouth of the river and the detection range of receivers within the BBWAT array, some detections at REC-1 were likely on fish swimming by the mouth of the river and not entering for the purpose of spawning. Thus, fish detected at REC-2 were considered as the total number of individuals that entered the river to potentially spawn in each year. REC-2 was not deployed until 2018, and therefore analysis and interpretation of spawning for the previous year (i.e. 2017) for both Walleye and Lake Sturgeon is limited and thus was not included in this study. For this assessment, a fish was considered as likely spawning at a given location if it was not detected at the next upstream receiver during the spawning season (i.e. April to June for Walleye and May to July for Lake Sturgeon). In addition, we were uncertain about the subsequent behaviour of fish tagged during the spawning season, so the spawning movements of fish were not assessed in the year they were tagged.

Before analysis of detection data, false detections were removed from the dataset. This was done following the method of Pincock (2012), who indicated that when using Vemco (now Innovasea) acoustic transmitter tags with a nominal delay of WILEY FRESHWATER FISH

120 seconds (i.e. transmits randomly every 60–180 s), it is recommended that single detections (i.e. not accompanied by another detection on the same receiver) within a one-hour time interval (i.e. 30 times the nominal delay of the tag) be removed. Given the nature of the receiver array (i.e. gated in a river), false detections were manually checked to determine if fish were detected on receivers above or below the single-detection receiver to ensure a true false detection, rather than a delayed detection of a fish moving in a section of the river outside the receiver range due to the nominal tag delay. Using the criteria above 1010 (0.18%) of 560,104 detections were flagged as false; after a manual check, only three of these detections were deemed truly false and removed from the dataset. Potential mortalities or removals were identified and were removed from each year's dataset for analysis, and all remaining fish had estimated tag lives that should have spanned the entirety of the analysis.

2.6 | Data analysis

To complete the first objective of determining the proportion of the tagged Black Bay Walleye that appear to use the river for spawning, the proportion of individual Walleye alive within the array and detected at receivers in the river during the spawning season (i.e. April to June) was assessed from 2018 through 2020. Based on the distances between each receiver and range testing, detection range overlap between receivers was deemed unlikely (Figure 1). Based on detections at each receiver, travel direction could be inferred. Objective two, assessing spawning site fidelity, was addressed by determining where individual Walleye were located (e.g. either in the Black Sturgeon River or in Black Bay) throughout the spawning season. There were concerns that the location of capture might influence future spawning migratory behaviour in Walleye, as individuals were tagged both in the Black Sturgeon River and in Black Bay. We addressed objective three by assessing whether there were differences in spawning location based on tagging location using chisquare contingency tables (Zar, 1999); we only included fish that had 3 years of spawning migration data in case there were inconsistencies across time.

The proportions of individual Walleye and Lake Sturgeon detected at each receiver in the Black Sturgeon River from 2018 through 2020 were used to investigate the fourth objective, to determine the extent of Walleye and Lake Sturgeon migration in the lower Black Sturgeon River. The annual consistency of the proportion of fish migrating upriver during the spawning season or remaining in Black Bay (objective 5) was assessed using chi-square contingency tables (Zar, 1999).

3 | RESULTS

In total, the migratory behaviour of 110 (2018), 124 (2019) and 106 (2020) Walleye representing 139 unique fish was assessed during the spawning period in Black Bay and the Black Sturgeon River (Table 1). When separated by tagging location, the number of Walleye available

for spawning annually that were tagged in Black Bay was 64 (2018), 73 (2019) and 64 (2020), and the number of individuals tagged in the Black Sturgeon River was 46 (2018), 51 (2019) and 42 (2020; Table 1). Four Lake Sturgeon were identified as emigrated or potential mortalities, which meant that 27 Lake Sturgeon were available for spawning for each year. The average length of tagged Lake Sturgeon was 1184 mm (min 1010 mm, max 1405 mm), and the average length of tagged Walleye was 610 mm (min 389 mm, max 792 mm; McKee et al., 2022). No individuals of either species were observed in both Black Bay and the Black Sturgeon River during the spawning period in a given year.

3.1 | Walleye use and movement in Black Bay and the Black Sturgeon River

A majority of Walleye were found to be exclusively using the Black Sturgeon River during the spawning season, but there were Walleye that never entered the river and remained in Black Bay and a few fish that were observed in both potential spawning areas in different years. Across all years of detections, 65% of tagged Walleye (90 individuals) were detected only in the river during the spawning season, 27% (38 individuals) consistently remained in Black Bay and 8% (11 individuals) demonstrated an absence of site fidelity and were detected in both the river and bay (Table 2). Similar proportions were observed for the subset of 83 fish for which we have all 3 years of data (i.e. were tagged prior to 2018 and were alive during the three spawning seasons); 58% (48 individuals) were consistently detected in the river, 31% (26 individuals) were consistently found in Black Bay and 11% (9 individuals) were observed in both the Black Sturgeon River and Black Bay during the spawning period(s) (Table 2). There was no evidence that individuals tagged in either the river or bay preferentially spawned in their tagging location as there were no differences detected in migratory behaviour between fish tagged in the Black Sturgeon River or Black Bay when the 83 fish for which we had all 3 years of data were assessed $(\chi^2 = 2.66, df = 2, p = .26).$

Walleye spawning migration patterns were remarkably consistent among years. The proportion of tagged Walleye entering the river during the spawning period and detected at REC-2 (17 rkm upstream of the river mouth) ranged from 67 to 69% (Figure 2). Nearly all fish detected at REC-2 moved upstream to receiver REC-3, located just downstream of a potential spawning area (i.e. Unnamed Rapids, Figure 1), where again, 66-68% of the tagged Walleye at large in a given year were detected. The second set of rapids (i.e. the Highway 17 Rapids; Figure 1) is located downstream of REC-6, and the proportion of fish detected upstream of REC-4 (in 2018-2020) and REC-5 (in 2020) ranged from 49 to 53%. While not available in 2018-2019, the proportions of Walleye detected at both REC-4 and REC-5 in 2020 were identical indicating no loss of fish between those two receivers (Figure 2). Detections at REC-7, the most upstream receiver located downstream of the Camp 43 Dam, ranged from <1% to 6% of the tagged Walleye at large in a given year. Thus, across all years, 16-19% of all tagged Walleye were likely spawning at the Unnamed Rapids

Ecology of FRESHWATER FISH -WILEY

TABLE 2 Walleye migration tracking histories (TH) is defined as a sequence of an individual's spawning activity and location observed across the three study years.

Year	TH 1	TH 2	TH 3	TH 4	TH 5	TH 6	TH7	TH 8	TH 9	TH 10	TH 11	TH 12	TH 13	TH 14	TH 15	TH 16
2018	BSR	BSR	BSR	UT	UT	BB	BB	BB	UT	BB	BSR	BSR	BSR	BB	UT	UT
2019	D/M	BSR	BSR	BSR	BSR	D/M	BB	BB	BB	BB	BB	BB	BSR	BSR	BB	BSR
2020	D/M	D/M	BSR	D/M	BSR	D/M	D/M	BB	BB	BSR	BB	BSR	BB	BSR	BSR	BB
Total	11	7	48	6	18	4	5	26	3	1	2	1	4	1	1	1
	Black S	Sturgeon	River tot	al=90		Black B	ay total=	=38		Mixed r	nigration	strategy	total=1	1		

Note: Possible states include fish observed to migrate into the Black Sturgeon River (BSR), remain in Black Bay (BB) or exhibit a mixed migration strategy where some years the fish are in the river but other years in the bay. 16 unique tracking histories were observed. For example, TH1 describes individuals whose states were spawning in the BSR in 2018, D/M in 2019 and D/M in 2020. Total (or N) represents the number of tagged individuals that displayed each tracking history. D/M = Dead or out-migrated, as we do not know the true fate of those individuals; UT = the fish in question was untagged (e.g. not tagged until the following year(s)) that year.

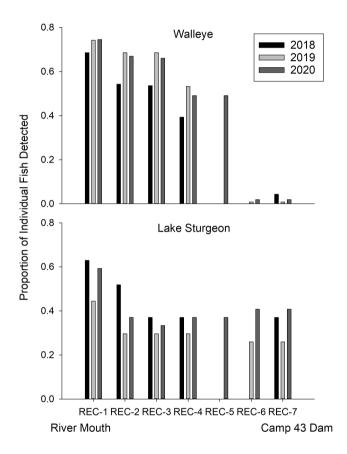


FIGURE 2 The proportion of Walleye (upper panel) and Lake Sturgeon (lower panel) alive and at large in each year detected at each receiver of the total number for that year. The bars represent the proportion of fish in a given year. Receivers are ordered by location from downstream (i.e. the river mouth) to upstream (i.e. the Camp 43 Dam). REC-5 in 2018 and 2019 and REC-6 in 2019 were not deployed within the array prior to the spawning season in that year.

location, 45–52% were likely spawning at the Highway 17 Rapids, 1–6% of Walleye were likely spawning below the Camp 43 Dam, while the remainder (31–33%) stayed in and were likely spawning in Black Bay. There was no difference in the proportions of fish detected at REC-2, REC-4 and REC-7, or remaining in Black Bay, across years (Table 3; χ^2 =5.4, df=6, *p*=.50).

TABLE 3 Frequency of observed Walleye migration strategy (spawning location) by tagging location for (i) all fish assessed over the 3-year study period, and (ii) only for fish that have data for the three spawning periods assessed.

		Tagging	glocation	
		BSR	BB	Total
(i)				
Spawning location	BSR	44	46	90
	BB	11	27	38
	Mix	5	6	11
	Total	60	79	139
(ii)				
Spawning location	BSR	22	26	48
	BB	7	19	26
	Mix	3	6	9
	Total	32	51	83

3.2 | Lake sturgeon movement in the Black Sturgeon River

The proportion of Lake Sturgeon (n = 27 in 2018, 2019 and 2020) detected at each receiver was also similar among years, with no difference in the proportions of fish either remaining in Black Bay, or being detected at REC-2, REC-4 and REC-7 across years ($\chi^2 = 1.5$, df=6, p=.96). The proportion of Lake Sturgeon detected entering the river during spawning season at REC-2 ranged from 37% to 52% (i.e. 10-14 individuals) annually. The remainder of the tagged Lake Sturgeon not entering the river to spawn were detected on other BBWAT receivers during the spawning period. The proportion of Lake Sturgeon at large detected at REC-7 (i.e. the receiver closest to the Camp 43 Dam), ranged from 33% to 41%. Across all years, a consistent trend was observed where Lake Sturgeon that did enter the river (i.e. detected at REC-2) migrated the full extent (i.e. to REC-7) until barred from further upstream movement by the Camp 43 Dam, with few exceptions (Figure 2). The Lake Sturgeon data show that some of the lower receivers were not 100% effective in detecting fish movement, as the proportion of fish detected at the two most upstream receivers was

WILEY FRESHWATER FISH

higher in 2020 than those further downstream (Figure 2). Ten Lake Sturgeon were detected alive in Black Bay, but not detected at REC-7 during the spawning season in any year.

4 | DISCUSSION

We identified some key differences in spawning behaviour between Walleye and Lake Sturgeon, two species which are at the centre of a barrier remediation debate in Black Bay, a large productive embayment in northwestern Lake Superior. We demonstrated the likely presence of a Black Bay Walleye metapopulation, consisting of both river and lake spawners. Approximately two-thirds of tagged Walleye consistently migrated into the Black Sturgeon River during the spawning season, while a smaller proportion (approximately one-quarter) appeared to be Black Bay spawners. The remaining individuals were present in both spawning locations across years. Walleye were primarily tagged post-spawn in either the lower Black Sturgeon River or in warmer, shallower areas in Black Bay, but tagging location did not appear to influence future spawning location. Walleye and Lake Sturgeon showed strongly consistent differences in the extent to which individuals migrated upstream in a fragmented river during the spawning season, despite our expectation that both species would migrate to and spawn at the base of the Camp 43 Dam. Of those that entered the river, only a small proportion of Walleye migrated to the dam annually, with the majority of fish appearing to find suitable spawning habitat in the lower river. In contrast, nearly all of the Lake Sturgeon that entered the river during the three spawning seasons migrated to the dam. Thus, if river connectivity was restored, either through the removal of the dam or modification to include selective fish passage, we would expect that the benefits of barrier remediation would not immediately be realized equally between the two species; Lake Sturgeon would likely more quickly demonstrate an increased spatial usage of the Black Sturgeon River based on the migration patterns observed in this study.

The identification of multiple spawning locations indicating different life-history strategies in the Black Bay Walleye population is not entirely a surprise, as Walleye in the Laurentian Great Lakes have three known life-history strategies: river resident-river spawner, lake resident-lake spawner and lake resident-river spawner (Bozek et al., 2011). Black Bay Walleye were initially believed to be comprised of almost exclusively lake spawners (Ryder, 1968), but contemporary evidence (habitat availability, genetics, spawning observations) suggested a remnant lake resident-river spawner population (Furlong et al., 2006; Garner et al., 2013). Our results indicate that both lake resident-river spawner and lake resident-lake spawner strategies are likely being utilized by Black Bay Walleye, as most but not all tagged Walleye migrated into the Black Sturgeon River at least once during the three spawning seasons encompassed by this study. Similarly, Lake Erie, has a large Walleye metapopulation that spawns both in rivers and on nearshore reef complexes representing both lake resident-river spawner and lake residentlake spawner populations (Goodyear et al., 1982; Matley et al., 2020; Stepien et al., 2012; Strange & Stepien, 2007). It is believed that having a mix of spawning life-history strategies helps Walleye populations

become resilient to environmental fluctuations during the spawning season (Bozek et al., 2011). Walleye are believed to generally demonstrate spawning site fidelity, returning to the same spawning location every spring (Olson & Scidmore, 1962). However, in the Great Lakes between 5 and 30% of individuals are believed to use alternate spawning habitats between years (Dembkowski et al., 2018; Hayden et al., 2018; Zhao et al., 2011). We observed a similar low number (8%) of Walleye using both the lake and river during the spawning season in this study. Whether the historic Black Bay Walleye population had proportions of lake resident-river spawner and lake resident-lake spawning strategies as the contemporary metapopulation remains unknown, as the historic population collapsed in the late 1960s showed no sign of recovery until the early 2000s commensurate with the stocking of various life stages from a variety of sources (Bobrowicz, 2010; Furlong et al., 2006; Garner et al., 2013), and the closure of the commercial Yellow Perch fishery.

One way to confirm the existence of both lake resident-river spawner and lake resident-lake spawner life-history strategies in Black Bay would be to determine if the two groups could be genetically discriminated. Earlier efforts using four microsatellite loci found no genetic differentiation between Walleye captured in the upper (above the Camp 43 Dam) and lower Black Sturgeon River or between historical and contemporary Black Bay samples (Wilson et al., 2007), suggesting a single lake resident-river spawner population in Black Bay. A follow-up study from the same laboratory using more (11) microsatellite loci and a larger sample size identified more complexity, detecting a significant genetic differentiation between Walleye from the upper and lower Black Sturgeon River, and an unresolved relationship between the historical Black Bay samples and the river populations (Garner et al., 2013). The identification of putative lake and river spawners based on their migration history from our telemetry results might help with the potential resolution of these two life-history strategies, as all previous sampling of fish captured in Black Bay could include fish from both populations. In addition, the recent development of a Great Lakes Walleye GTSeg panel will provide an opportunity for stock discrimination using the most advanced genomic tools, which are better at discriminating among populations than neutral genetic markers such as microsatellites (Euclide et al., 2022).

There are alternative explanations for our preferred interpretation that there are both lake resident-river spawner and lake resident-lake spawner life-history strategies present in a Black Bay metapopulation. For example, Walleye could be exhibiting prolonged periods of skipped spawning, or using alternative spawning tributaries; however, we view these alternative explanations as unlikely. Skipped spawning has been documented for many iteroparous fishes, as skipped spawning could offer a fitness advantage (Jørgensen et al., 2006; Rideout et al., 2005; Rideout & Tomkiewicz, 2011). Female Walleye have been found to skip reproduction events, likely due to inadequate lipid reserves (Henderson et al., 1996). However, there is no evidence of Walleye sequentially skipping multiple spawning years, and we identified 26 tagged fish for which we had three full years of data that never entered the Black Sturgeon River. This strongly suggests that those fish are spawning elsewhere. This is not to say that skipped spawning is not a possible strategy for some Black Bay Walleye, as we did have

11 tagged fish that were detected in either the river or bay in different spawning years. While we attribute those individuals to having a mixed-migration strategy and not exhibiting site fidelity, skipped spawning is a viable alternate explanation for those fish. A second alternative to the presence of both lake resident-river spawner and lake resident-lake spawner life-history strategies is the use of other spawning tributaries. There are smaller tributaries entering Black Bay, and the BBWAT study did place receivers in the second largest tributary, the Wolf River. While the Wolf River was infrequently visited by tagged Walleye, there was no evidence based on the timing of those incursions that they were spawning in the river. Overall, we are confident in our interpretation that a metapopulation exists comprised of both lake resident-river spawner and lake resident-lake spawners.

We observed consistent differences in the extent of Walleye and Lake Sturgeon annual spawning migrations up the Black Sturgeon River. Lake Sturgeon likely spawned at the base of the Camp 43 Dam as, unlike Walleye, most individuals migrated upstream all the way to the dam during the spawning season. Across all years, Lake Sturgeon entering the river migrated their full extent until barred from further upstream movement by the Camp 43 Dam, with few exceptions. This behaviour is supported by other studies that have demonstrated that, when prevented from further migration, Lake Sturgeon will spawn at the base of dams that pose an impassable barrier and prevent access to historic spawning grounds (Bruch et al., 2016; Peterson et al., 2007; Thiem et al., 2013). Conversely, it is not unusual to have multiple Walleye spawning locations within a single spawning tributary. There are a number of potential spawning sites in close proximity downstream of the Camp 43 Dam in the Black Sturgeon River, and our telemetry data indicate two locations were consistently accessed across years during the spawning season. While physical habitat characteristics of these potential spawning locations have not been fully studied, each location has an associated water feature associated with higher water velocities (i.e. dam and rapids). There are a number of other tributaries in the Great Lakes where multiple spawning sites are observed in close proximity, including the Maumee (Schmidt et al., 2020) and Muskegon (Rutherford et al., 2016) rivers.

A smaller proportion of Lake Sturgeon than Walleye migrated into the Black Sturgeon River annually during the spawning season, likely because female Lake Sturgeon do not reach sexually maturity until late in life (15-20 years) and exhibit spawning periodicity, spawning every 3-7 years (COSEWIC, 2017; Kerr et al., 2010). Spawning periodicity is different that skipped spawning, as it takes sturgeons multiple years to develop eggs to the point where they are viable, versus skipped spawning where eggs are usually reabsorbed due to unfavourable environmental or physiological conditions (Rideout et al., 2005). Late maturation and spawning periodicity may explain why 10 of the tagged Lake Sturgeon were never detected as part of the spawning migration over the course of our 3 year study, as they may have been too young to be sexually mature during the study period or the study duration may not be long enough to have had all females migrate to spawn if their periodicity is longer than 3 years. It is also important to note that Lake Sturgeon do have non-spawning conspecifics that migrate with the spawners (Peterson et al., 2007). Thus, some migrating Lake Sturgeon of younger ages may not be spawning and simply migrating with the

FRESHWATER FISH -WILEY-

spawning conspecifics. As such, individuals not migrating to the Camp 43 Dam may not have reached sexual maturation.

An additional difference to note between our handling of the two species is that the majority of the Lake Sturgeon were captured in Black Bay outside of the spawning season, whereas Walleye were captured and tagged primarily immediately post-spawn in both the lower Black Sturgeon River and shallow, warm areas in Black Bay. Ideally, Walleye from would have been tagged when the metapopulation was fully mixed in Black Bay (e.g. Beacham et al., 2019; Faust et al., 2019; Jensen et al., 2021). Unfortunately, most of these Walleye disperse into deeper, cooler water in the summer months (McKee et al., 2022) making it logistically challenging to capture and tag with a low risk of mortality. Therefore, the decision was made to try and capture Walleye post-spawn from both the lower river and embayment areas in the hopes of capturing individuals with different spawning life-history typologies. The fact that tagging location did not affect spawning location, as there were no differences detected in spawning location choice between fish tagged in the Black Sturgeon River or Black Bay, demonstrates that despite the limitations of our tagging procedure we did not overly bias the outcome of one of our main objectives, as we were able to identify both lake resident-river spawner and lake resident-lake spawner life-history strategies.

5 | MANAGEMENT IMPLICATIONS

It remains unclear how critical access to additional habitat in the Black Sturgeon River is for improving the probability of recovery for Walleye and Lake Sturgeon in Black Bay. While we identified that only a small percentage of Walleve migrated to the base of the Camp 43 Dam, genetic assessment demonstrates a historical connection between the population in the upper watershed above the dam and Black Bay (Garner et al., 2013; Wilson et al., 2007). Similarly, Lake Sturgeon genetics shows a historical connection throughout the Black Sturgeon River watershed (Wilson et al., 2022). These studies indicate that both species historically migrated up the Black Sturgeon River well past the site of the existing Camp 43 Dam. It is difficult to speculate how long it would take for a larger proportion of the Walleye that use the lower river to spawn to begin to migrate further upstream if the barrier was removed or upstream passage provided; it is also likely that these two mitigation measures would have different outcomes, as dam removal would restore natural flows and geomorphic processes, while the success of engineered fish passage solutions, especially for Lake Sturgeon, is often poor (Bobrowicz, 2010). Movement upstream could be density-dependent, with individuals looking to move upstream if the densities of spawners in other areas get too high, as has been observed for some marine fishes (Bacheler et al., 2009; Bartolino et al., 2011). Walleye populations have shown a 10-fold increase in abundance and consistent recruitment in Black Bay over the past 20 years, though recovery has plateaued for the past decade. There are high-quality spawning habitats identified above the Camp 43 Dam that are currently used by the populations of both species that are present above the barrier (Bobrowicz, 2010),

WILEY FRESHWATER FISH

and it is possible that access to these habitats would allow further growth of the population. Auer (1996) hypothesized, based on body length-migration relationships from other sturgeon species, that Lake Sturgeon need long stretches (250–300km) of barrier-free tributary access to allow proper egg development and support self-sustaining populations. The 17 km of river available below the Camp 43 Dam is well below that recommended threshold and could be the reason why the Lake Sturgeon population in the Black Sturgeon River remains low despite the removal of known stressors such as commercial (closed in 1990) and recreational (closed in 2008) fisheries (Bobrowicz, 2010). More recent assessments have demonstrated that Lake Sturgeon can fully develop self-sustaining populations in much smaller, fragmented reaches if the proper habitats for all life stages to be successful are available (Bruch et al., 2016; McDougall et al., 2017). A better understanding of the bottleneck to Lake Sturgeon recovery in Black Bay would help determine whether allowing access to upstream habitat through barrier mitigation may help recover Lake Sturgeon without implementing mitigation measures that are less desirable to local managers and stakeholders, such as stocking, which have been necessary for Lake Sturgeon rehabilitation in other Lake Superior tributaries.

Overall, our movement findings agree with other researchers who suggest that there could be a benefit for the passage of desirable native fishes in the Black Sturgeon watershed (e.g. Furlong et al., 2006; Garner et al., 2013; Wilson et al., 2022), as long as the passage of non-native species remains impeded (Mclaughlin et al., 2013; Rahel & Mclaughlin, 2020). There remains uncertainty about how quickly these benefits would be realized for Walleye, given how few individuals currently migrate to the Camp 43 Dam, but Lake Sturgeon would almost certainly take advantage of additional, upstream habitat access if provided. Currently, there are Great Lakes tributaries where trap and sort fishways have been implemented to address the challenge of maintaining control of invasive species while permitting passage of native fishes (Miehls et al., 2020). Trap and sort fishways are costly to operate as they require manual sorting, but they are effective at blocking further Sea Lamprey migration and could also keep undesirable Pacific salmonids out of the upper part of the watershed. However, assessments of these fishways found that the ultimate passage of desirable fish to be quite variable (7-88%, depending on species and fishway in question), and fish experienced migration delays of 5-28 days (Pratt et al., 2009). A trap and sort fishway at the Camp 43 Dam would require funding for construction and annually for staff to conduct the sorting, and there is uncertainty about whether such a facility could pass Lake Sturgeon during the spawning migration (Bobrowicz, 2010).

The Camp 43 Dam is a 'lowermost barrier', the first structure within a tributary that blocks fish passage (Zielinski et al., 2019). These lowermost barriers are a critical component of the strategy of Sea Lamprey control in the Great Lakes (Zielinski & Freiburger, 2021). The use of Sea Lamprey control barriers has created tension between stakeholders that value Sea Lamprey control versus those that value the connectivity of rivers for native fish passage (McLaughlin et al., 2013). Zielinski et al. (2019) noted that the Great Lakes Fishery Commission is leading a project on selective and bi-directional fish passage, titled FishPass, to provide up- and downstream passage of desirable, native fishes, but restrict movement

of undesirable fish (i.e. invasive Sea Lamprey; http://www.glfc.org/fishp ass.php). While this project is in its infancy, potential solutions such as incorporating sorting akin to recycling facilities to select for target traits of undesirable fishes to impede passage but select for passage of desirable fishes have been promising (Zielinski et al., 2020). Although the effectiveness of this system has yet to be tested in the field, findings of the FishPass project and other research underway or planned may yield potential solutions for selective fish passage at the Camp 43 Dam, where full connectivity (i.e. dam removal) would have unintended consequences (i.e. further dispersal of invasive Sea Lamprey) but selective connectivity could aid in ecosystem restoration (Zielinski et al., 2020).

AUTHOR CONTRIBUTIONS

FF, KES, MDR secured funding. KK, TCP, SJC, KES conceived study. FF, MDR, TCP conducted field work. KK, TCP analyzed data. KK, TCP wrote original draft, all authors reviewed and edited.

ACKNOWLEDGEMENTS

This study was supported by Fisheries and Oceans Canada (DFO), the Ontario Ministry of Natural Resources and Forestry (MNRF) and Carleton University. We thank the staff at the Upper Great Lakes Management Unit of the MNRF as well as Graydon McKee for their role in fieldwork and data collection. Bill Gardner and Lisa O'Connor (DFO) and Tim Cano (MRNF) led the Lake Sturgeon capture, tagging and data coordination. We are also grateful to the contributions of an anonymous reviewer; their criticisms and suggestions greatly improved this manuscript. Open Access funding provided by the Fisheries and Oceans Canada library.

FUNDING INFORMATION

This study was funded by Fisheries and Oceans Canada, and Canada Ontario Agreement funding was provided to the Ontario Ministry of Natural Resources and Forestry.

CONFLICT OF INTEREST STATEMENT

The authors declare no conflict of interest.

DATA AVAILABILITY STATEMENT

These data are available through the Great Lakes Acoustic Telemetry Observation System database on request.

ORCID

Karen E. Smokorowski b https://orcid.org/0000-0003-1530-7024 Michael D. Rennie b https://orcid.org/0000-0001-7533-4759 Thomas C. Pratt b https://orcid.org/0009-0003-3648-2144

REFERENCES

- Auer, N. A. (1996). Importance of habitat and migration to sturgeons with emphasis on lake sturgeon. *Canadian Journal of Fisheries and Aquatic Sciences*, 53, 152–160.
- Auer, N. A. (2003). A Lake sturgeon rehabilitation plan for Lake Superior. Great Lakes Fishery Commission, Miscellaneous Publication 2003-2.
- Bacheler, N. M., Bailey, K. M., Ciannelli, L., Bartolino, V., & Chan, K. (2009). Density-dependent, landscape, and climate effects on spawning

distribution of walleye pollock Theragra chalcogramma. Marine Ecology Progress Series, 391, 1-12.

- Bartolino, V., Ciannelli, L., Bacheler, N., & Chan, K. (2011). Ontogenetic and sex-specific differences in density-dependent habitat selection of a marine fish population. Ecology, 92, 189-200.
- Beacham, T. D., Wallace, C., Jonsen, K., Mcintosh, B., Candy, J. R., Willis, D., Lynch, C., Sébastien, J., Bernatchez, L., & Withler, R. E. (2019). Comparison of coded-wire tagging with parentage-based tagging and genetic stock identification in a large-scale coho salmon fisheries application in British Columbia, Canada. Evolutionary Applications, 12, 230–254.
- Bobrowicz, S. M. (2010). Black Bay and Black Sturgeon River native fisheries rehabilitation – options evaluation. Upper Great Lakes Management Unit, Ontario Ministry of Natural Resources and Forestry.
- Bozek, M. A., Haxton, T. J., & Raabe, J. K. (2011). Walleye and sauger habitat. In B. A. Barton (Ed.), Biology, management, and culture of walleye and sauger (pp. 133-197). American Fisheries Society.
- Bruch, R. M., Haxton, T. J., Koenigs, R., Welsh, A., & Kerr, S. J. (2016). Status of Lake sturgeon (Acipenser fulvescens Rafinesque 1817) in North America. Journal of Applied Ichthyology, 32, 162-190.
- Christie, W. J. (1974). Changes in the fish species composition of the Great Lakes. Journal of the Fisheries Research Board of Canada, 31, 827–854.
- Cooke, S. J., Nguyen, V. M., Murchie, K. J., Thiem, J. D., Donaldson, M. R., Hinch, S. G., Brown, R. S., & Fisk, A. (2013). To tag or not to tag: Animal welfare, conservation, and stakeholder considerations in fish tracking studies that use electronic tags. Journal of International Wildlife Law & Policy, 16, 352-374.
- COSEWIC. (2017). COSEWIC assessment and status report on the Lake sturgeon Acipenser fulvescens, Western Hudson Bay populations, Saskatchewan-Nelson River populations, southern Hudson Bay-James Bay populations and Great Lakes-upper St. Lawrence Populations in Canada.
- Deinet, S., Scott-Gatty, K., Rotton, H., Twardek, W. M., Marconi, V., McRae, L., Baumgartner, L. J., Brink, K., Claussen, J. E., Cooke, S. J., Darwall, W., Eriksson, B. K., Garcia de Leaniz, C., Hogan, Z., Royte, J., Silva, L. G. M., Thieme, M. L., Tickner, D., Waldman, J., ... Berkhuysen, A. (2020). The living planet index (LPI) for migratory freshwater fish: Technical report (pp. 1–56). World Fish Migration Foundation.
- Dembkowski, D. J., Isermann, D. A., Hogler, S. R., Larson, W. A., & Turnquist, K. N. (2018). Stock structure, dynamics, demographics, and movements of walleyes spawning in four tributaries to Green Bay. Journal of Great Lakes Research, 44, 970-978.
- Dumont, P., D'Amours, J., Thibodeau, S., Dubuc, N., Verdon, R., Garceau, S., Bilodeau, P., Mailhot, Y., & Fortin, R. (2011). Effects of the development of a newly created spawning ground in the des Prairies River (Quebec, Canada) on the reproductive success of lake sturgeon (Acipenser fulvescens). Journal of Applied Ichthyology, 27, 394-404.
- Ebener, M. P., & Pratt, T. C. (2021). The state of Lake Superior in 2017. Great Lakes Fishery Commission Special Publication 2021-02.
- ECCC & USEPA. (2022). State of the Great Lakes 2022 Technical Report. Cat No. En161-3/1E-PDF. EPA 905-R-22-004.
- Ecclestone, A., Haxton, T. J., Pratt, T. C., Wilson, C. C., & Whillans, T. (2020). Seasonal use of two unregulated Lake Superior tributaries by lake sturgeon. Journal of Great Lakes Research, 46, 1369-1381.
- Euclide, P. T., Larson, W. A., Bootsma, M., Miller, L. M., Scribner, K. T., Stott, W., Wilson, C. C., & Latch, E. K. (2022). A new GTSeq resource to facilitate multijurisdictional research and management of walleye Sander vitreus. Ecology and Evolution, 12, 1–15.
- Faust, M. D., Vandergoot, C. S., Brenden, T. O., Kraus, R. T., Hartman, T., & Krueger, C. C. (2019). Acoustic telemetry as a potential tool for mixed-stock analysis of fishery harvest: A feasibility study using Lake Erie walleye. Canadian Journal of Fisheries and Aquatic Sciences, 76, 1019-1030
- Friday, M. J. (2004). Population Characteristics of Black Sturgeon River Lake Sturgeon. Upper Great Lakes Management Unit. Lake Superior Technical Report No. 2004-01. Thunder Bay, Ontario.

- FRESHWATER FISH -WILEY Furlong, P., Foster, R. F., Colby, P. J., & Friday, M. (2006). Black Sturgeon River dam: A barrier to the rehabilitation of Black Bay Walleye. Upper Great Lakes Management Unit, Ontario Ministry of Natural Resources and Forestry, Northern Bioscience Consulting.
- Garner, S. R., Bobrowicz, S. M., & Wilson, C. C. (2013). Genetic and ecological assessment of population rehabilitation: Walleve in Lake Superior. Ecological Applications, 23, 594–605.
- Goodier, J. L. (1982). The fish and fisheries of Canadian Lake Superior. Toronto, Ontario.
- Goodyear, C. D., Edsall, T. A., Dempsey, D. M. O., Moss, G. D., & Polanski, P. E. (1982). Atlas of the spawning and nursery areas of Great Lakes fishes. Volume II. Lake Superior.
- Grigorovich, I. A., Korniushin, A. V., Gray, D. K., Duggan, I. C., Colautti, R. I., & MacIsaac, H. J. (2003). Lake Superior: An invasion coldspot? Hydrobiologia, 499, 191-210.
- Harkness, W. J. K., & Dymond, J. R. (1961). The Lake sturgeon: The history of its fishery and problems of conservation. Ontario Department of Lands and Forests.
- Haxton, T., Friday, M., Cano, T., & Hendry, C. (2014). Variation in lake sturgeon (Acipenser fulvescens Rafinesque, 1817) abundance in rivers across Ontario, Canada. Journal of Applied Ichthyology, 30, 1335-1341.
- Haxton, T., Whelan, G., Bruch, R., Haxton, B. T., Whelan, G., Bruch, R., Haxton, T., Whelan, G., & Bruch, R. (2014). Historical biomass and sustainable harvest of Great Lakes lake sturgeon (Acipenser fulvescens Rafinesque, 1817). Journal of Applied Ichthyology, 30, 1371-1378.
- Haxton, T. J., & Findlay, C. S. (2008). Variation in lake sturgeon (Acipenser fulvescens) abundance and growth among river reaches in a large regulated river. Canadian Journal of Fisheries and Aquatic Sciences, 65, 645-657.
- Hayden, T. A., Binder, T. R., Holbrook, C. M., Vandergoot, C. S., Fielder, D. G., Cooke, S. J., Dettmers, J. M., & Krueger, C. C. (2018). Spawning site fidelity and apparent annual survival of walleye (Sander vitreus) differ between a Lake Huron and Lake Erie tributary. Ecology of Freshwater Fish, 27, 339-349.
- Henderson, B. A., Wong, J. L., & Nepszy, S. J. (1996). Reproduction of walleye in Lake Erie: Allocation of energy. Canadian Journal of Fisheries and Aquatic Sciences, 53, 127-133.
- Heupel, M. R., Semmens, J. M., & Hobday, A. J. (2006). Automated acoustic tracking of aquatic animals: Scales, design and deployment of listening station arrays. Marine and Freshwater Research, 57, 113.
- Hoff, M. (2003). A rehabilitation plan for walleye populations and habitats in Lake Superior. Great Lakes Fishery Commission Miscellaneous Publication 2003-01.
- Horns, W. H., Bronte, C. R., Busiahn, T. R., Ebener, M. P., Eshenroder, R. L., Gorenflo, T., Kmiecik, N., Mattes, W., Peck, J. W., Petzold, M., & Schreiner, D. R. (2003). Fish-community objectives for Lake Superior. Great Lakes Fishery Commission Special Publication 03-01.
- Jensen, A. J., Schreck, C. B., Hess, J. E., Bohn, S., Malley, K. G. O., & Peterson, J. T. (2021). Application of genetic stock identification and parentage-based tagging in a mixed-stock recreational Chinook salmon fishery. North American Journal of Fisheries Management, 41, 130 - 141
- Jørgensen, C., Ernande, B., Fiksen, Ø., & Dieckmann, U. (2006). The logic of skipped spawning in fish. Canadian Journal of Fisheries and Aquatic Sciences, 63, 200-211.
- Kelso, J. R. M., Steedman, R. J., & Stoddart, S. (1996). Historical causes of change in Great Lakes fish stocks and the implications for ecosystem rehabilitation. Canadian Journal of Fisheries and Aquatic Sciences, 53, 10 - 19
- Kemp, P. S., & O'Hanley, J. R. (2010). Procedures for evaluating and prioritising the removal of fish passage barriers: A synthesis. Fisheries Management and Ecology, 17, 297–322.
- Kerr, S. J., Davison, M. J., & Funnel, E. (2010). A review of Lake sturgeon habitat requirements and strategies to protect and enhance sturgeon habitat. Fisheries Policy Section, Biodiversity Branch, Ontario Ministry of Natural Resources.

VILEY FRESHWATER FISH

- Krueger, C. C., Holbrook, C. M., Binder, T. R., Vandergoot, C. S., Hayden, T. A., Hondorp, D. W., Nate, N., Paige, K., Riley, S. C., Fisk, A. T., & Cooke, S. J. (2018). Acoustic telemetry observation systems: Challenges encountered and overcome in the Laurentian Great Lakes. *Canadian Journal of Fisheries and Aquatic Sciences*, *75*, 1755–1763.
- Lawrie, A. H. (1978). The fish community of Lake Superior. *Journal of Great Lakes Research*, 4, 513–549.
- Lawrie, A. H., & Rahrer, J. F. (1973). Lake Superior: A case history of the Lake and its fisheries. Great Lakes Fishery Commission Technical Report 19. Ann Arbor, Michigan.
- Matley, J. K., Faust, M. D., Raby, G. D., Zhao, Y., Robinson, J., MacDougall, T., Hayden, T. A., Fisk, A. T., Vandergoot, C. S., & Krueger, C. C. (2020). Seasonal habitat-use differences among Lake Erie's walleye stocks. *Journal of Great Lakes Research*, 46, 609–621.
- McDougall, C. A., Welsh, A. B., Gosselin, T., Anderson, W. G., & Nelson, P. A. (2017). Rethinking the influence of hydroelectric development on gene flow in a long-lived fish, the Lake sturgeon Acipenser fulvescens. PLoS One, 12, e0174269.
- McKee, G., Hornsby, R. L., Fischer, F., Dunlop, E. S., Mackereth, R., Pratt, T. C., & Rennie, M. (2022). Alternative migratory strategies related to life history differences in the walleye (*Sander vitreus*). *Movement Ecology*, 10, 1–11.
- Mclaughlin, R. L., Smyth, E. R. B., Castro-Santos, T., Jones, M. L., Koops, M. A., Pratt, T. C., & Vélez-Espino, L. A. (2013). Unintended consequences and trade-offs of fish passage. *Fish and Fisheries*, 14, 580-604.
- Miehls, S., Sullivan, P., Twohey, M., Barber, J., & McDonald, R. (2020). The future of barriers and trapping methods in the sea lamprey (*Petromyzon marinus*) control program in the Laurentian Great Lakes. *Reviews in Fish Biology and Fisheries*, 30, 1–24.
- Muir, A. M., Krueger, C. C., & Hansen, M. J. (2012). Re-establishing Lake trout in the Laurentian Great Lakes: Past, present, and future. In W. W. Taylor, A. J. Lynch, & N. J. Leonard (Eds.), *Great Lakes fisheries policy and management: A binational perspective* (pp. 533–588). Michigan State University Press.
- Olson, D. E., & Scidmore, W. J. (1962). Homing behaviour of spawning walleyes. Transactions of the American Fisheries Society, 91, 355–361.
- Olson, K., Piszczek, P., Hoffman, J., & Margenau, T. (2016). Population Dynamics, Sport and Commercial Harvest and Management of St. Louis River Walleye (1981-2015). Wisconsin Department of Natural Resources, Bureau of Fisheries Management, Fisheries Management Report No. 156.
- Peterson, D. L., Vecsei, P., & Jennings, C. A. (2007). Ecology and biology of the lake sturgeon: A synthesis of current knowledge of a threatened north American Acipenseridae. *Reviews in Fish Biology and Fisheries*, 17, 59–76.
- Pincock, D. G. (2012). False detections: What they are and how to remove them from detection data. Application note, document #: DOC-004691 version 03. AMIRIX Systems Inc.
- Pratt, T. C., O'Connor, L. M., Hallett, A. G., Mclaughlin, R. L., Katopodis, C., Hayes, D. B., & Bergstedt, R. A. (2009). Balancing aquatic habitat fragmentation and control of invasive species: Enhancing selective fish passage at sea lamprey control barriers. *Transactions of the American Fisheries Society*, 138, 652–665.
- Rahel, F. J., & Mclaughlin, R. L. (2020). Selective fragmentation and the management of fish movement across anthropogenic barriers. *Ecological Applications*, 28, 2066–2081.
- Rideout, R. M., Rose, G. A., & Burton, M. P. M. (2005). Skipped spawning in female iteroparous fishes. *Fish and Fisheries*, *6*, 50–72.
- Rideout, R. M., & Tomkiewicz, J. (2011). Skipped spawning in fishes: More common than you might think. *Marine and Coastal Fisheries*, *3*, 176–189.
- Rutherford, E. S., Allison, J., Ruetz, C. R., III, Nohner, J. K., Elliott, J. R., Dufour, M. R., Neal, R. P. O., & Jude, D. J. (2016). Density and survival of walleye eggs and larvae in a Great Lakes tributary. *Transactions of the American Fisheries Society*, 145, 563–577.

GHTSLINK()

- Ryder, R. A. (1968). Dynamics and exploitation of mature walleyes, *Stizostedion vitreum*, in the Nipigon Bay region of Lake Superior. *Journal of the Fisheries Research Board of Canada*, 25, 1347–1376.
- Schmidt, B. A., Tucker, T. R., Collier, J. J., Mayer, C. M., Roseman, E. F., Stott, W., & Pritt, J. J. (2020). Determining habitat limitations of Maumee River walleye production to western Lake Erie fish stocks: Documenting a spawning ground barrier. *Journal of Great Lakes Research*, 46, 1661–1673.
- Schneider, J. C., & Leach, J. H. (1977). Walleye (Stizostedion vitreum vitreum) fluctuations in the Great Lakes and possible causes, 1800-1975. Journal of the Fisheries Research Board of Canada, 34, 1878–1889.
- Stepien, C. A., Banda, J. A., Murphy, D. M., & Haponski, A. E. (2012). Temporal and spatial genetic consistency of walleye spawning groups. *Transactions of the American Fisheries Society*, 141, 660–672.
- Strange, R. M., & Stepien, C. A. (2007). Genetic divergence and connectivity among river and reef spawning groups of walleye (Sander vitreus vitreus) in Lake Erie. Canadian Journal of Fisheries and Aquatic Sciences, 64, 437–448.
- Thiem, J. D., Hatin, D., Dumont, P., Van Der Kraak, G., & Cooke, S. J. (2013). Biology of lake sturgeon (*Acipenser fulvescens*) spawning below a dam on the Richelieu River, Quebec: Behaviour, egg deposition, and endocrinology. *Canadian Journal of Zoology*, 91, 175–186.
- Thieme, M., Birnie-Gauvin, K., Opperman, J. J., Franklin, P. A., Richter, H., Baumgartner, L., Ning, N., Vu, A. V., Brink, K., Sakala, M., O'Brien, G. C., Petersen, R., Tongchai, P., & Cooke, S. J. (2023). Measures to safeguard and restore river connectivity. *Environmental Reviews*, 00, 1–23.
- Walter, L. M., Dettmers, J. M., & Tyson, J. T. (2021). Considering aquatic connectivity trade-offs in Great Lakes barrier removal decisions. *Journal of Great Lakes Research*, 47, S430–S438.
- Welsh, A., Hill, T., Quinlan, H., Robinson, C., & May, B. (2008). Genetic assessment of lake sturgeon population structure in the Laurentian Great Lakes. North American Journal of Fisheries Management, 28, 572–591.
- Wilson, C. C., Haxton, T., Wozney, K. M., & Friday, M. (2022). Historical genetic connectivity of lake sturgeon in a dammed Great Lakes tributary. *Journal of Great Lakes Research*, 48, 798–805.
- Wilson, C. C., Lavender, M., & Black, J. (2007). Genetic assessment of walleye (Sander vitreus) restoration efforts and options in Nipigon Bay and Black Bay, Lake Superior. *Journal of Great Lakes Research*, 33, 133–144.
 Zar, L.H. (1999). *Biostaticital analysis* (4th ed.). Propring Hall.
- Zar, J. H. (1999). *Biostatistical analysis* (4th ed.). Prentice-Hall.
- Zhao, Y., Einhouse, D. W., & MacDougall, T. M. (2011). Resolving some of the complexity of a mixed-origin walleye population in the east basin of Lake Erie using a mark-recapture study. North American Journal of Fisheries Management, 31, 379–389.
- Zielinski, D. P., & Freiburger, C. (2021). Advances in fish passage in the Great Lakes basin. *Journal of Great Lakes Research*, 47, S439–S447.
- Zielinski, D. P., McLaughlin, R., Castro-Santos, T., Paudel, B., Hrodey, P., & Muir, A. (2019). Alternative sea lamprey barrier technologies: History as a control tool. *Reviews in Fisheries Science & Aquaculture*, 27, 438–457.
- Zielinski, D. P., McLaughlin, R. L., Pratt, T. C., Goodwin, R. A., & Muir, A. M. (2020). Single-stream recycling inspires selective fish passage solutions for the connectivity conundrum in aquatic ecosystems. *Bioscience*, 70, 871–886.

How to cite this article: Kosziwka, K., Cooke, S. J., Smokorowski, K. E., Fischer, F., Dunlop, E. S., Rennie, M. D., & Pratt, T. C. (2024). The spatial extent of Walleye and Lake Sturgeon spawning migrations below a dam in the lower Black Sturgeon River, Lake Superior. *Ecology of Freshwater Fish*, 33, e12792. <u>https://doi.org/10.1111/eff.12792</u>

APPENDIX A

Serial_Number

1232059

1232064

Black Sturgeon River

ID_Code

Walleye

Walleye

19956

19961

Common_Name_E Weight Sex

U

U

Release_Location	Release_Date
Black Bay – Hurkett Cove	25-05-2018
Black Bay – Hurkett Cove	25-05-2018
Black Bay – Hurkett Cove	24-05-2018
Black Bay - Hurkett Cove	24-05-2018
Black Bay – Hurkett Cove	24-05-2018
Black Bay - Hurkett Cove	10-05-2017
Black Bay - Hurkett Cove	10-05-2017
Black Bay - Hurkett Cove	09-05-2017
Black Bay – Hurkett Cove	10-05-2017
Black Bay – Hurkett Cove	09-05-2017
Black Bay – Hurkett Cove	10-05-2017
Black Bay - Hurkett Cove	09-05-2017
Black Bay – Hurkett Cove	09-05-2017
Black Bay – Hurkett Cove	10-05-2017
Black Bay – Hurkett Cove	09-05-2017
Black Bay - Hurkett Cove	10-05-2017
Black Bay - Hurkett Cove	09-05-2017
Black Bay - Hurkett Cove	09-05-2017
Black Bay - Hurkett Cove	10-05-2017
Black Bay – Hurkett Cove	25-05-2018
Black Bay – Hurkett Cove	25-05-2018
Black Bay – Hurkett Cove	25-05-2018
Black Bay - Hurkett Cove	25-05-2018
Black Bay - Hurkett Cove	25-05-2018
Black Bay - Hurkett Cove	25-05-2018
Black Bay - Delaney Island	12-05-2017
Black Bay - Hurkett Cove	12-05-2017
Black Bay - Hurkett Cove	12-05-2017
Black Bay - Hurkett Cove	12-05-2017
, Black Bay – Hurkett Cove	12-05-2017
, Black Bay – Hurkett Cove	12-05-2017
, Black Bay – Hurkett Cove	12-05-2017
, Black Bay – Hurkett Cove	12-05-2017
Black Bay – Hurkett Cove	12-05-2017
Black Bay - Hurkett Cove	12-05-2017
Black Bay - Hurkett Cove	12-05-2017
Black Bay - Hurkett Cove	12-05-2017
Black Bay - Hurkett Cove	12-05-2017
Black Bay - Hurkett Cove	11-09-2018
Black Bay – Hurkett Cove	11-09-2018
Black Bay – Hurkett Cove	11-09-2018
Black Bay – Hurkett Cove	06-06-2017
Black Bay – Hurkett Cove	06-06-2017
Black Bay – Hurkett Cove	06-06-2017
Black Bay – Hurkett Cove	20-05-2016
Slack Bay Hurkett COVE	20 00 2010

120200.	17701	(faile)		•	Black Bay Colamator	Black Bay Flantett Corto	20 00 2010
1266077	6531	Walleye		U	Black Bay – Coldwater	Black Bay – Hurkett Cove	24-05-2018
1266078	6533	Walleye		U	Black Bay – Coldwater	Black Bay – Hurkett Cove	24-05-2018
1266080	6537	Walleye		U	Black Bay – Coldwater	Black Bay – Hurkett Cove	24-05-2018
1241410	18864	Walleye	2.65	F	Black Bay – Coldwater	Black Bay – Hurkett Cove	10-05-2017
1232014	19911	Walleye	2.465	U	Black Bay – Coldwater	Black Bay – Hurkett Cove	10-05-2017
1232016	19913	Walleye		U	Black Bay – Coldwater	Black Bay – Hurkett Cove	09-05-2017
1232017	19914	Walleye	2.22	U	Black Bay – Coldwater	Black Bay – Hurkett Cove	10-05-2017
1232019	19916	Walleye		U	Black Bay – Coldwater	Black Bay – Hurkett Cove	09-05-2017
1232020	19917	Walleye	3.4	U	Black Bay – Coldwater	Black Bay – Hurkett Cove	10-05-2017
1232022	19919	Walleye		U	Black Bay – Coldwater	Black Bay – Hurkett Cove	09-05-2017
1232023	19920	Walleye		U	Black Bay – Coldwater	Black Bay – Hurkett Cove	09-05-2017
1232024	19921	Walleye	2.94	U	Black Bay – Coldwater	Black Bay – Hurkett Cove	10-05-2017
1232025	19922	Walleye		U	Black Bay – Coldwater	Black Bay – Hurkett Cove	09-05-2017
1232027	19924	Walleye	5.6	U	Black Bay – Coldwater	Black Bay – Hurkett Cove	10-05-2017
1232028	19925	Walleye		U	Black Bay – Coldwater	Black Bay – Hurkett Cove	09-05-2017
1232029	19926	Walleye		U	Black Bay – Coldwater	Black Bay – Hurkett Cove	09-05-2017
1232030	19927	Walleye	2.93	U	Black Bay – Coldwater	Black Bay – Hurkett Cove	10-05-2017
1232052	19949	Walleye		U	Black Bay – Coldwater	Black Bay – Hurkett Cove	25-05-2018
1232055	19952	Walleye		U	Black Bay – Coldwater	Black Bay – Hurkett Cove	25-05-2018
1232056	19953	Walleye		U	Black Bay – Coldwater	Black Bay – Hurkett Cove	25-05-2018
1232057	19954	Walleye		U	Black Bay – Coldwater	Black Bay – Hurkett Cove	25-05-2018
1232063	19960	Walleye		М	Black Bay – Coldwater	Black Bay – Hurkett Cove	25-05-2018
1232065	19962	Walleye		М	Black Bay – Coldwater	Black Bay - Hurkett Cove	25-05-2018
1266084	6545	Walleye	3.21	U	Black Bay – Delaney Island	Black Bay – Delaney Island	12-05-2017
1232031	19928	Walleye	1.89	М	Black Bay - Delaney Island	Black Bay - Hurkett Cove	12-05-2017
1232032	19929	Walleye	2.645	U	Black Bay – Delaney Island	Black Bay – Hurkett Cove	12-05-2017
1232034	19931	Walleye	3.93	U	Black Bay - Delaney Island	Black Bay - Hurkett Cove	12-05-2017
1232035	19932	Walleye	2.735	U	Black Bay – Delaney Island	Black Bay - Hurkett Cove	12-05-2017
1232036	19933	Walleye	1.865	U	Black Bay - Delaney Island	Black Bay - Hurkett Cove	12-05-2017
1232037	19934	Walleye	3.68	U	Black Bay – Delaney Island	Black Bay – Hurkett Cove	12-05-2017
1232038	19935	Walleye	2.775	М	Black Bay – Delaney Island	Black Bay - Hurkett Cove	12-05-2017
1232039	19936	Walleye	1.625	U	Black Bay – Delaney Island	Black Bay – Hurkett Cove	12-05-2017
1232041	19938	Walleye	2.685	М	Black Bay – Delaney Island	Black Bay - Hurkett Cove	12-05-2017
1232044	19941	Walleye	2.535	М	Black Bay – Delaney Island	Black Bay – Hurkett Cove	12-05-2017
1232045	19942	Walleye	2.13	U	Black Bay – Delaney Island	Black Bay - Hurkett Cove	12-05-2017
1232047	19944	Walleye	2.31	М	Black Bay – Delaney Island	Black Bay - Hurkett Cove	12-05-2017
1241414	18868	Walleye		U	Black Bay – Hurkett Cove	Black Bay - Hurkett Cove	11-09-2018
1241417	18871	Walleye		U	Black Bay – Hurkett Cove	Black Bay – Hurkett Cove	11-09-2018
1241423	18877	Walleye		U	Black Bay – Hurkett Cove	Black Bay – Hurkett Cove	11-09-2018
1266079	6535	Walleye	3.13	U	Black Bay – Hurkett Cove	Black Bay – Hurkett Cove	06-06-2017
1266081	6539	Walleye	1.74	U	Black Bay – Hurkett Cove	Black Bay – Hurkett Cove	06-06-2017
1266083	6543	Walleye	2.71	U	Black Bay – Hurkett Cove	Black Bay – Hurkett Cove	06-06-2017
1241390	18844	Walleye	1.795	U	Black Bay - Hurkett Cove	Black Bay – Hurkett Cove	20-05-2016

Capture_Location

Black Bay - Coldwater

Black Bay - Coldwater

^{L4 of 15}	LEY-	Cology of RESHWATER FI	сц				KOSZIWKA ET A
Serial_Number	ID Code	Common_Name_E		Sex	Capture_Location	Release_Location	Release_Date
1241392	18846	Walleye	2.76	U	Black Bay – Hurkett Cove	Black Bay - Hurkett Cove	20-05-2016
1241372	18847	Walleye	1.835	U	Black Bay – Hurkett Cove	Black Bay – Hurkett Cove	20-05-2016
1241373	18848	Walleye	2.38	U	Black Bay – Hurkett Cove	Black Bay – Hurkett Cove	20-05-2016
1241374	18849	Walleye	2.795	U	Black Bay – Hurkett Cove	Black Bay – Hurkett Cove	20-05-2016
1241375	18851	Walleye	2.775	U			20-05-2016
1241377			2.40	U	Black Bay – Hurkett Cove	Black Bay – Hurkett Cove	
	18853	Walleye	1.94	U	Black Bay – Hurkett Cove Black Bay – Hurkett Cove	Black Bay – Hurkett Cove Black Bay – Hurkett Cove	20-05-2016
1241401	18855	Walleye			,	,	20-05-2016
1241403	18857	Walleye	3.325	U	Black Bay - Hurkett Cove	Black Bay – Hurkett Cove	20-05-2016
1241429	18883	Walleye	2.995 3.96	U U	Black Bay - Hurkett Cove	Black Bay – Hurkett Cove	20-05-2016
1241430	18884	Walleye			Black Bay - Hurkett Cove	Black Bay – Hurkett Cove	20-05-2016
1241431	18885	Walleye	1.865	U	Black Bay - Hurkett Cove	Black Bay – Hurkett Cove	20-05-2016
1241432	18886	Walleye	2.055	U	Black Bay - Hurkett Cove	Black Bay - Hurkett Cove	20-05-2016
1241433	18887	Walleye	3.035	U	Black Bay – Hurkett Cove	Black Bay – Hurkett Cove	20-05-2016
1241435	18889	Walleye	2.29	U	Black Bay - Hurkett Cove	Black Bay – Hurkett Cove	20-05-2016
1241437	18891	Walleye	3.56	U	Black Bay – Hurkett Cove	Black Bay – Hurkett Cove	20-05-2016
1241440	18894	Walleye	2.115	U	Black Bay – Hurkett Cove	Black Bay – Hurkett Cove	20-05-2016
1241441	18895	Walleye	1.83	U	Black Bay – Hurkett Cove	Black Bay – Hurkett Cove	20-05-2016
1241442	18896	Walleye	1.595	U	Black Bay – Hurkett Cove	Black Bay – Hurkett Cove	20-05-2016
1241443	18897	Walleye	1.825	U	Black Bay – Hurkett Cove	Black Bay – Hurkett Cove	20-05-2016
1241480	18934	Walleye	2.005	U	Black Bay – Hurkett Cove	Black Bay – Hurkett Cove	20-05-2016
1241483	18937	Walleye	1.8	U	Black Bay – Hurkett Cove	Black Bay – Hurkett Cove	20-05-2016
1241484	18938	Walleye	1.77	U	Black Bay – Hurkett Cove	Black Bay – Hurkett Cove	20-05-2016
1241485	18939	Walleye	2.385	U	Black Bay – Hurkett Cove	Black Bay – Hurkett Cove	20-05-2016
1241486	18940	Walleye	2.62	U	Black Bay – Hurkett Cove	Black Bay – Hurkett Cove	20-05-2016
1241487	18941	Walleye	2.285	U	Black Bay – Hurkett Cove	Black Bay – Hurkett Cove	20-05-2016
1232048	19945	Walleye	1.655	М	Black Bay – Hurkett Cove	Black Bay – Hurkett Cove	12-05-2017
1232061	19958	Walleye		U	Black Bay – Hurkett Cove	Black Bay – Hurkett Cove	25-05-2018
1232078	19975	Walleye	1.125	U	Black Bay – Pearl Harbour	Black Bay – Pearl Harbour	19-07-2016
1232079	19976	Walleye	2.76	U	Black Bay – Pearl Harbour	Black Bay – Pearl Harbour	19-07-2016
1232068	19965	Walleye	2.14	U	Black Bay – Squaw Bay	Black Bay – Squaw Bay	27-06-2016
1232069	19966	Walleye	2.445	U	Black Bay – Squaw Bay	Black Bay – Squaw Bay	27-06-2016
1232071	19968	Walleye	2.415	U	Black Bay – Squaw Bay	Black Bay – Squaw Bay	27-06-2016
1232074	19971	Walleye	1.26	U	Black Bay – Squaw Bay	Black Bay – Squaw Bay	27-06-2016
1232080	19977	Walleye		F	Black Bay – Squaw Bay	Black Bay – Squaw Bay	23-10-2020
1241444	18898	Walleye	1.9	U	Black Sturgeon River	Black Sturgeon River	12-05-2016
1241446	18900	Walleye	1.71	М	Black Sturgeon River	Black Sturgeon River	12-05-2016
1241448	18902	Walleye	1.94	U	Black Sturgeon River	Black Sturgeon River	12-05-2016
1241449	18903	Walleye	1.7	М	Black Sturgeon River	Black Sturgeon River	12-05-2016
1241450	18904	Walleye	1.79	U	Black Sturgeon River	Black Sturgeon River	12-05-2016
1241451	18905	Walleye	1.905	М	Black Sturgeon River	Black Sturgeon River	12-05-2016
1241452	18906	Walleye	1.42	U	Black Sturgeon River	Black Sturgeon River	12-05-2016
1241453	18907	Walleye	1.185	М	Black Sturgeon River	Black Sturgeon River	12-05-2016
1241462	18916	Walleye	2.65	U	Black Sturgeon River	Black Sturgeon River	10-05-2016
1241463	18917	Walleye	3.175	F	Black Sturgeon River	Black Sturgeon River	10-05-2016
1241465	18919	Walleye	2.05	М	Black Sturgeon River	Black Sturgeon River	10-05-2016
			4.075		Black Stores an Birran		10.05.001/
1241466	18920	Walleye	1.975	М	Black Sturgeon River	Black Sturgeon River	10-05-2016

16000633, 2024, 4. Downladed from https://onlinelibury.wiley.com/doi/0.1111/cft.12792 by Michael Rennie - Lakehead University, Wiley Online Library on [30/10/2024]. See the Terms and Conditions (https://onlinelibury.wiley.com/terms-and-conditions) on Wiley Online Library for rules of use; OA articles are governed by the applicable Creative Commons License

RIGHTSLINK()

Serial_Number ID_Code Common_Name_E Weight Sex Capture_Location Release_Location Release_Location 1241468 18922 Walleye 2.83 F Black Sturgeon River Black Sturgeon River Black Sturgeon River 10-05-2016 1241472 18926 Walleye 1.45 M Black Sturgeon River Black Sturgeon River Black Sturgeon River 10-05-2016 1241473 18927 Walleye 1.76 M Black Sturgeon River Black Sturgeon River 10-05-2016 1241475 18929 Walleye 1.76 M Black Sturgeon River Black Sturgeon River 10-05-2016 1241474 18930 Walleye 2.51 U Black Sturgeon River Black Sturgeon River 11-05-2016 1241477 18930 Walleye 2.6 F Black Sturgeon River Black Sturgeon River 11-05-2016 1241479 18933 Walleye 1.8 M Black Sturgeon River Black Sturgeon River Black Sturgeon River Black Sturgeon River 12-05-20
1241469 18923 Walleye 2.16 F Black Sturgeon River Black Sturgeon River 10-05-2016 1241472 18926 Walleye 1.45 M Black Sturgeon River Black Sturgeon River 10-05-2016 1241473 18927 Walleye 1.7 U Black Sturgeon River Black Sturgeon River 10-05-2016 1241474 18928 Walleye 1.76 M Black Sturgeon River Black Sturgeon River 10-05-2016 1241475 18929 Walleye 2.51 U Black Sturgeon River Black Sturgeon River 10-05-2016 1241478 18932 Walleye 2.51 U Black Sturgeon River Black Sturgeon River 11-05-2016 1241478 18932 Walleye 2.6 F Black Sturgeon River Black Sturgeon River 11-05-2016 1241479 18933 Walleye M Black Sturgeon River Black Sturgeon River 12-05-2018 1266070 6515 Walleye U Black Sturgeon River Black Bay - Hurkett Co
1241472 18926 Walleye 1.45 M Black Sturgeon River Black Sturgeon River 10-05-2016 1241473 18927 Walleye 1.7 U Black Sturgeon River Black Sturgeon River 10-05-2016 1241474 18928 Walleye 1.76 M Black Sturgeon River Black Sturgeon River 10-05-2016 1241475 18929 Walleye 1.88 U Black Sturgeon River Black Sturgeon River 10-05-2016 1241476 18930 Walleye 2.51 U Black Sturgeon River Black Sturgeon River 11-05-2016 1241477 18931 Walleye 2.6 F Black Sturgeon River Black Sturgeon River 11-05-2016 1241479 18932 Walleye 2.6 F Black Sturgeon River Black Sturgeon River Black Sturgeon River Black Sturgeon River 11-05-2016 1241479 18932 Walleye 1.6 M Black Sturgeon River U 0-05-2018 1246070 6515
1241473 18927 Walleye 1.7 U Black Sturgeon River Black Sturgeon River 10-05-2016 1241474 18928 Walleye 1.76 M Black Sturgeon River Black Sturgeon River 10-05-2016 1241475 18929 Walleye 1.88 U Black Sturgeon River Black Sturgeon River 10-05-2016 1241476 18930 Walleye 2.51 U Black Sturgeon River Black Sturgeon River 10-05-2016 1241477 18931 Walleye 2.6 F Black Sturgeon River Black Sturgeon River Black Sturgeon River 11-05-2016 1241477 18933 Walleye 2.6 F Black Sturgeon River Black
1241474 18928 Walleye 1.76 M Black Sturgeon River Black Sturgeon River 10-05-2016 1241475 18929 Walleye 1.88 U Black Sturgeon River Black Sturgeon River 10-05-2016 1241476 18930 Walleye 2.51 U Black Sturgeon River Black Sturgeon River 10-05-2016 1241477 18931 Walleye 2.6 F Black Sturgeon River Black Sturgeon River 11-05-2016 1241479 18933 Walleye 1.84 M Black Sturgeon River Black Sturgeon River 12-05-2016 1241479 18933 Walleye 1.84 M Black Sturgeon River Black Say - Hurkett Cove 24-05-2018 1266070 6517 Walleye U Black Sturgeon River Black Bay - Hurkett Cove 24-05-2018 1266073 6523 Walleye U Black Sturgeon River Black Bay - Hurkett Cove 24-05-2018 1266075 652
1241475 18929 Walleye 1.88 U Black Sturgeon River Black Sturgeon River 10-05-2016 1241476 18930 Walleye 2.51 U Black Sturgeon River Black Sturgeon River 10-05-2016 1241477 18931 Walleye 2.7 F Black Sturgeon River Black Sturgeon River 11-05-2016 1241478 18932 Walleye 2.6 F Black Sturgeon River Black Sturgeon River 11-05-2016 1241479 18933 Walleye 1.84 M Black Sturgeon River Black Sturgeon River 12-05-2016 1232050 19947 Walleye M Black Sturgeon River Black Bay - Hurkett Cove 25-05-2018 1266070 6515 Walleye U Black Sturgeon River Black Bay - Hurkett Cove 24-05-2018 1266072 6521 Walleye U Black Sturgeon River Black Bay - Hurkett Cove 24-05-2018 1266073 6523 Walleye U Black Sturgeon River Black Bay - Hurkett Cove 24-05-2018 1266074 6525 Walleye U Black Sturge
1241476 18930 Walleye 2.51 U Black Sturgeon River Black Sturgeon River 10-05-2016 1241477 18931 Walleye 2.7 F Black Sturgeon River Black Sturgeon River 11-05-2016 1241478 18932 Walleye 2.6 F Black Sturgeon River Black Sturgeon River 11-05-2016 1241479 18933 Walleye 1.84 M Black Sturgeon River Black Sturgeon River 12-05-2016 1232050 19947 Walleye W Black Sturgeon River Black Bay - Hurkett Cove 25-05-2018 1266069 6515 Walleye U Black Sturgeon River Black Bay - Hurkett Cove 24-05-2018 1266070 6517 Walleye U Black Sturgeon River Black Bay - Hurkett Cove 24-05-2018 1266073 6523 Walleye U Black Sturgeon River Black Bay - Hurkett Cove 24-05-2018 1266074 6525 Walleye U Black Sturgeon River Black Bay - Hurkett Cove 24-05-2018 <tr< td=""></tr<>
1241477 18931 Walleye 2.7 F Black Sturgeon River Black Sturgeon River 11-05-2016 1241478 18932 Walleye 2.6 F Black Sturgeon River Black Sturgeon River 11-05-2016 1241479 18933 Walleye 1.84 M Black Sturgeon River Black Sturgeon River 12-05-2016 1232050 19947 Walleye M Black Sturgeon River Black Bay - Hurkett Cove 25-05-2018 1266069 6515 Walleye U Black Sturgeon River Black Bay - Hurkett Cove 24-05-2018 1266070 6517 Walleye U Black Sturgeon River Black Bay - Hurkett Cove 24-05-2018 1266072 6521 Walleye U Black Sturgeon River Black Bay - Hurkett Cove 24-05-2018 1266073 6523 Walleye U Black Sturgeon River Black Bay - Hurkett Cove 24-05-2018 1266074 6525 Walleye U Black Sturgeon River Black Bay - Hurkett Cove 24-05-2018 12660
124147818932Walleye2.6FBlack Sturgeon RiverBlack Sturgeon River11-05-2016124147918933Walleye1.84MBlack Sturgeon RiverBlack Sturgeon River12-05-2016123205019947WalleyeMBlack Sturgeon RiverBlack Bay - Hurkett Cove25-05-201812660696515WalleyeUBlack Sturgeon RiverBlack Bay - Hurkett Cove24-05-201812660706517WalleyeUBlack Sturgeon RiverBlack Bay - Hurkett Cove24-05-201812660726521WalleyeUBlack Sturgeon RiverBlack Bay - Hurkett Cove24-05-201812660736523WalleyeUBlack Sturgeon RiverBlack Bay - Hurkett Cove24-05-201812660746525WalleyeUBlack Sturgeon RiverBlack Bay - Hurkett Cove24-05-201812660756527WalleyeUBlack Sturgeon RiverBlack Bay - Hurkett Cove24-05-201812910697055WalleyeMBlack Sturgeon RiverBlack Bay - Hurkett Cove24-05-201812910717057WalleyeMBlack Sturgeon RiverBlack Bay - Hurkett Cove24-05-201812910727058WalleyeUBlack Sturgeon RiverBlack Bay - Hurkett Cove12-05-2017124141918866Walleye1.345UBlack Sturgeon RiverBlack Bay - Hurkett Cove12-05-2017124141318867Walleye1.825UBlack Sturgeon RiverBlack Bay -
124147918933Walleye1.84MBlack Sturgeon RiverBlack Sturgeon River12-05-2016123205019947WalleyeMBlack Sturgeon RiverBlack Bay - Hurkett Cove25-05-201812660696515WalleyeUBlack Sturgeon RiverBlack Bay - Hurkett Cove24-05-201812660706517WalleyeUBlack Sturgeon RiverBlack Bay - Hurkett Cove24-05-201812660726521WalleyeUBlack Sturgeon RiverBlack Bay - Hurkett Cove24-05-201812660736523WalleyeUBlack Sturgeon RiverBlack Bay - Hurkett Cove24-05-201812660746525WalleyeUBlack Sturgeon RiverBlack Bay - Hurkett Cove24-05-201812660756527WalleyeUBlack Sturgeon RiverBlack Bay - Hurkett Cove24-05-201812910697055WalleyeUBlack Sturgeon RiverBlack Bay - Hurkett Cove25-05-201812910717057WalleyeMBlack Sturgeon RiverBlack Bay - Hurkett Cove25-05-201812910727058Walleye1.435UBlack Sturgeon RiverBlack Bay - Hurkett Cove24-05-2019124141018863Walleye1.435UBlack Sturgeon RiverBlack Bay - Hurkett Cove12-05-2017124141318867Walleye1.435UBlack Sturgeon RiverBlack Bay - Hurkett Cove12-05-2017124141318867Walleye1.345UBlack Sturgeon River
123205019947WalleyeMBlack Sturgeon RiverBlack Bay - Hurkett Cove25-05-201812660696515WalleyeUBlack Sturgeon RiverBlack Bay - Hurkett Cove24-05-201812660706517WalleyeUBlack Sturgeon RiverBlack Bay - Hurkett Cove24-05-201812660726521WalleyeUBlack Sturgeon RiverBlack Bay - Hurkett Cove24-05-201812660736523WalleyeUBlack Sturgeon RiverBlack Bay - Hurkett Cove24-05-201812660746525WalleyeUBlack Sturgeon RiverBlack Bay - Hurkett Cove24-05-201812660756527WalleyeUBlack Sturgeon RiverBlack Bay - Hurkett Cove24-05-201812660756527WalleyeUBlack Sturgeon RiverBlack Bay - Hurkett Cove24-05-201812910697055WalleyeMBlack Sturgeon RiverBlack Bay - Hurkett Cove25-05-201812910717057WalleyeMBlack Sturgeon RiverBlack Bay - Hurkett Cove24-05-201812910727058Walleye1.435UBlack Sturgeon RiverBlack Bay - Hurkett Cove12-05-2017124141218866Walleye1.345UBlack Sturgeon RiverBlack Bay - Hurkett Cove12-05-2017124141318867Walleye1.345UBlack Sturgeon RiverBlack Bay - Hurkett Cove12-05-2017124141318869Walleye1.345UBlack Sturgeon RiverB
12660696515WalleyeUBlack Sturgeon RiverBlack Bay - Hurkett Cove24-05-201812660706517WalleyeUBlack Sturgeon RiverBlack Bay - Hurkett Cove24-05-201812660726521WalleyeUBlack Sturgeon RiverBlack Bay - Hurkett Cove24-05-201812660736523WalleyeUBlack Sturgeon RiverBlack Bay - Hurkett Cove24-05-201812660746525WalleyeUBlack Sturgeon RiverBlack Bay - Hurkett Cove24-05-201812660756527WalleyeUBlack Sturgeon RiverBlack Bay - Hurkett Cove24-05-201812910697055WalleyeMBlack Sturgeon RiverBlack Bay - Hurkett Cove24-05-201812910717057WalleyeMBlack Sturgeon RiverBlack Bay - Hurkett Cove24-05-201812910727058WalleyeMBlack Sturgeon RiverBlack Bay - Hurkett Cove24-05-2017124141218864Walleye1.435UBlack Sturgeon RiverBlack Bay - Hurkett Cove12-05-2017124141318867Walleye1.345UBlack Sturgeon RiverBlack Bay - Hurkett Cove12-05-2017124141518869Walleye1.825UBlack Sturgeon RiverBlack Bay - Hurkett Cove12-05-2017124141518870Walleye1.825UBlack Sturgeon RiverBlack Bay - Hurkett Cove12-05-2017124141418870Walleye1.825UBlack Sturgeon
12660706517WalleyeUBlack Sturgeon RiverBlack Bay - Hurkett Cove24-05-201812660726521WalleyeUBlack Sturgeon RiverBlack Bay - Hurkett Cove24-05-201812660736523WalleyeUBlack Sturgeon RiverBlack Bay - Hurkett Cove24-05-201812660746525WalleyeUBlack Sturgeon RiverBlack Bay - Hurkett Cove24-05-201812660756527WalleyeUBlack Sturgeon RiverBlack Bay - Hurkett Cove24-05-201812910697055WalleyeMBlack Sturgeon RiverBlack Bay - Hurkett Cove25-05-201812910717057WalleyeMBlack Sturgeon RiverBlack Bay - Hurkett Cove24-05-201812910727058WalleyeMBlack Sturgeon RiverBlack Bay - Hurkett Cove24-05-2017124141218866Walleye1.435UBlack Sturgeon RiverBlack Bay - Hurkett Cove12-05-2017124141218867Walleye1.345UBlack Sturgeon RiverBlack Bay - Hurkett Cove12-05-2017124141318867Walleye3.125UBlack Sturgeon RiverBlack Bay - Hurkett Cove12-05-2017124141518869Walleye1.825UBlack Sturgeon RiverBlack Bay - Hurkett Cove12-05-2017124141418870Walleye1.825UBlack Sturgeon RiverBlack Bay - Hurkett Cove12-05-2017124141518869Walleye1.825U
12660726521WalleyeUBlack Sturgeon RiverBlack Bay - Hurkett Cove24-05-201812660736523WalleyeUBlack Sturgeon RiverBlack Bay - Hurkett Cove24-05-201812660746525WalleyeUBlack Sturgeon RiverBlack Bay - Hurkett Cove24-05-201812660756527WalleyeUBlack Sturgeon RiverBlack Bay - Hurkett Cove24-05-201812910697055WalleyeMBlack Sturgeon RiverBlack Bay - Hurkett Cove24-05-201812910717057WalleyeMBlack Sturgeon RiverBlack Bay - Hurkett Cove24-05-201812910727058WalleyeMBlack Sturgeon RiverBlack Bay - Hurkett Cove24-05-201812910727058Walleye1.435UBlack Sturgeon RiverBlack Bay - Hurkett Cove24-05-2017124140918863Walleye1.435UBlack Sturgeon RiverBlack Bay - Hurkett Cove12-05-2017124141218866Walleye1.345UBlack Sturgeon RiverBlack Bay - Hurkett Cove12-05-2017124141318867Walleye3.125UBlack Sturgeon RiverBlack Bay - Hurkett Cove12-05-2017124141518869Walleye1.825UBlack Sturgeon RiverBlack Bay - Hurkett Cove12-05-2017124141618870Walleye1.525UBlack Sturgeon RiverBlack Bay - Hurkett Cove12-05-2017124141918873Walleye1.525
12660736523WalleyeUBlack Sturgeon RiverBlack Bay - Hurkett Cove24-05-201812660746525WalleyeUBlack Sturgeon RiverBlack Bay - Hurkett Cove24-05-201812660756527WalleyeUBlack Sturgeon RiverBlack Bay - Hurkett Cove24-05-201812910697055WalleyeMBlack Sturgeon RiverBlack Bay - Hurkett Cove25-05-201812910717057WalleyeMBlack Sturgeon RiverBlack Bay - Hurkett Cove24-05-201812910727058WalleyeUBlack Sturgeon RiverBlack Bay - Hurkett Cove24-05-201812910727058Walleye1.435UBlack Sturgeon RiverBlack Bay - Hurkett Cove24-05-20171241410918863Walleye1.435UBlack Sturgeon RiverBlack Bay - Hurkett Cove12-05-2017124141218866Walleye1.345UBlack Sturgeon RiverBlack Bay - Hurkett Cove12-05-2017124141318867Walleye3.125UBlack Sturgeon RiverBlack Bay - Hurkett Cove12-05-2017124141518869Walleye1.825UBlack Sturgeon RiverBlack Bay - Hurkett Cove12-05-2017124141618870Walleye3.085UBlack Sturgeon RiverBlack Bay - Hurkett Cove12-05-2017124141818872Walleye1.525UBlack Sturgeon RiverBlack Bay - Hurkett Cove12-05-2017124141918873Walleye
12660746525WalleyeUBlack Sturgeon RiverBlack Bay - Hurkett Cove24-05-201812660756527WalleyeUBlack Sturgeon RiverBlack Bay - Hurkett Cove24-05-201812910697055WalleyeMBlack Sturgeon RiverBlack Bay - Hurkett Cove25-05-201812910717057WalleyeMBlack Sturgeon RiverBlack Bay - Hurkett Cove24-05-201812910727058WalleyeMBlack Sturgeon RiverBlack Bay - Hurkett Cove24-05-201812910727058WalleyeUBlack Sturgeon RiverBlack Bay - Hurkett Cove24-05-2017124140918863Walleye1.435UBlack Sturgeon RiverBlack Bay - Hurkett Cove12-05-2017124141218866Walleye1.345UBlack Sturgeon RiverBlack Bay - Hurkett Cove12-05-2017124141318867Walleye3.125UBlack Sturgeon RiverBlack Bay - Hurkett Cove12-05-2017124141518869Walleye1.825UBlack Sturgeon RiverBlack Bay - Hurkett Cove12-05-2017124141618870Walleye3.085UBlack Sturgeon RiverBlack Bay - Hurkett Cove12-05-2017124141818872Walleye1.525UBlack Sturgeon RiverBlack Bay - Hurkett Cove12-05-2017124141918873Walleye2.1MBlack Sturgeon RiverBlack Bay - Hurkett Cove12-05-2017124142118875Walleye
12660746525WalleyeUBlack Sturgeon RiverBlack Bay - Hurkett Cove24-05-201812660756527WalleyeUBlack Sturgeon RiverBlack Bay - Hurkett Cove24-05-201812910697055WalleyeMBlack Sturgeon RiverBlack Bay - Hurkett Cove25-05-201812910717057WalleyeMBlack Sturgeon RiverBlack Bay - Hurkett Cove24-05-201812910727058WalleyeMBlack Sturgeon RiverBlack Bay - Hurkett Cove24-05-201812910727058WalleyeUBlack Sturgeon RiverBlack Bay - Hurkett Cove24-05-2017124140918863Walleye1.435UBlack Sturgeon RiverBlack Bay - Hurkett Cove12-05-2017124141218866Walleye1.345UBlack Sturgeon RiverBlack Bay - Hurkett Cove12-05-2017124141318867Walleye3.125UBlack Sturgeon RiverBlack Bay - Hurkett Cove12-05-2017124141518869Walleye1.825UBlack Sturgeon RiverBlack Bay - Hurkett Cove12-05-2017124141618870Walleye3.085UBlack Sturgeon RiverBlack Bay - Hurkett Cove12-05-2017124141818872Walleye1.525UBlack Sturgeon RiverBlack Bay - Hurkett Cove12-05-2017124141918873Walleye2.1MBlack Sturgeon RiverBlack Bay - Hurkett Cove12-05-2017124142118875Walleye
12660756527WalleyeUBlack Sturgeon RiverBlack Bay - Hurkett Cove24-05-201812910697055WalleyeMBlack Sturgeon RiverBlack Bay - Hurkett Cove25-05-201812910717057WalleyeMBlack Sturgeon RiverBlack Bay - Hurkett Cove24-05-201812910727058WalleyeUBlack Sturgeon RiverBlack Bay - Hurkett Cove24-05-2018124140918863Walleye1.435UBlack Sturgeon RiverBlack Bay - Hurkett Cove12-05-2017124141218866Walleye1.345UBlack Sturgeon RiverBlack Bay - Hurkett Cove12-05-2017124141318867Walleye3.125UBlack Sturgeon RiverBlack Bay - Hurkett Cove12-05-2017124141518869Walleye1.825UBlack Sturgeon RiverBlack Bay - Hurkett Cove12-05-2017124141618870Walleye3.085UBlack Sturgeon RiverBlack Bay - Hurkett Cove12-05-2017124141818872Walleye1.525UBlack Sturgeon RiverBlack Bay - Hurkett Cove12-05-2017124141918873Walleye2.1MBlack Sturgeon RiverBlack Bay - Hurkett Cove12-05-2017124142118875Walleye1.045UBlack Sturgeon RiverBlack Bay - Hurkett Cove12-05-2017124142118875Walleye1.045UBlack Sturgeon RiverBlack Bay - Hurkett Cove12-05-20171241421
12910697055WalleyeMBlack Sturgeon RiverBlack Bay - Hurkett Cove25-05-201812910717057WalleyeMBlack Sturgeon RiverBlack Bay - Hurkett Cove24-05-201812910727058WalleyeUBlack Sturgeon RiverBlack Bay - Hurkett Cove24-05-201812910727058Walleye1.435UBlack Sturgeon RiverBlack Bay - Hurkett Cove24-05-2017124140918863Walleye1.345UBlack Sturgeon RiverBlack Bay - Hurkett Cove12-05-2017124141218866Walleye3.125UBlack Sturgeon RiverBlack Bay - Hurkett Cove12-05-2017124141518867Walleye1.825UBlack Sturgeon RiverBlack Bay - Hurkett Cove12-05-2017124141618870Walleye3.085UBlack Sturgeon RiverBlack Bay - Hurkett Cove12-05-2017124141818872Walleye1.525UBlack Sturgeon RiverBlack Bay - Hurkett Cove12-05-2017124141918873Walleye2.1MBlack Sturgeon RiverBlack Bay - Hurkett Cove12-05-2017124142118875Walleye1.045UBlack Sturgeon RiverBlack Bay - Hurkett Cove12-05-2017124142118875Walleye1.045UBlack Sturgeon RiverBlack Bay - Hurkett Cove12-05-2017124142118875Walleye1.045UBlack Sturgeon RiverBlack Bay - Hurkett Cove12-05-2017 <t< td=""></t<>
12910717057WalleyeMBlack Sturgeon RiverBlack Bay - Hurkett Cove24-05-201812910727058WalleyeUBlack Sturgeon RiverBlack Bay - Hurkett Cove24-05-2018124140918863Walleye1.435UBlack Sturgeon RiverBlack Bay - Hurkett Cove12-05-2017124141218866Walleye1.345UBlack Sturgeon RiverBlack Bay - Hurkett Cove12-05-2017124141318867Walleye3.125UBlack Sturgeon RiverBlack Bay - Hurkett Cove12-05-2017124141518869Walleye1.825UBlack Sturgeon RiverBlack Bay - Hurkett Cove12-05-2017124141618870Walleye3.085UBlack Sturgeon RiverBlack Bay - Hurkett Cove12-05-2017124141818872Walleye1.525UBlack Sturgeon RiverBlack Bay - Hurkett Cove12-05-2017124141918873Walleye2.1MBlack Sturgeon RiverBlack Bay - Hurkett Cove12-05-2017124142118875Walleye1.045UBlack Sturgeon RiverBlack Bay - Hurkett Cove12-05-2017
12910727058WalleyeUBlack Sturgeon RiverBlack Bay - Hurkett Cove24-05-2018124140918863Walleye1.435UBlack Sturgeon RiverBlack Bay - Hurkett Cove12-05-2017124141218866Walleye1.345UBlack Sturgeon RiverBlack Bay - Hurkett Cove12-05-2017124141318867Walleye3.125UBlack Sturgeon RiverBlack Bay - Hurkett Cove12-05-2017124141518869Walleye1.825UBlack Sturgeon RiverBlack Bay - Hurkett Cove12-05-2017124141618870Walleye3.085UBlack Sturgeon RiverBlack Bay - Hurkett Cove12-05-2017124141818872Walleye1.525UBlack Sturgeon RiverBlack Bay - Hurkett Cove12-05-2017124141918873Walleye2.1MBlack Sturgeon RiverBlack Bay - Hurkett Cove12-05-2017124142118875Walleye1.045UBlack Sturgeon RiverBlack Bay - Hurkett Cove12-05-2017
124140918863Walleye1.435UBlack Sturgeon RiverBlack Bay - Hurkett Cove12-05-2017124141218866Walleye1.345UBlack Sturgeon RiverBlack Bay - Hurkett Cove12-05-2017124141318867Walleye3.125UBlack Sturgeon RiverBlack Bay - Hurkett Cove12-05-2017124141518869Walleye1.825UBlack Sturgeon RiverBlack Bay - Hurkett Cove12-05-2017124141618870Walleye3.085UBlack Sturgeon RiverBlack Bay - Hurkett Cove12-05-2017124141818872Walleye1.525UBlack Sturgeon RiverBlack Bay - Hurkett Cove12-05-2017124141918873Walleye2.1MBlack Sturgeon RiverBlack Bay - Hurkett Cove12-05-2017124142118875Walleye1.045UBlack Sturgeon RiverBlack Bay - Hurkett Cove12-05-2017
1241412 18866 Walleye 1.345 U Black Sturgeon River Black Bay - Hurkett Cove 12-05-2017 1241413 18867 Walleye 3.125 U Black Sturgeon River Black Bay - Hurkett Cove 12-05-2017 1241413 18869 Walleye 1.825 U Black Sturgeon River Black Bay - Hurkett Cove 12-05-2017 1241416 18870 Walleye 3.085 U Black Sturgeon River Black Bay - Hurkett Cove 12-05-2017 1241418 18872 Walleye 1.525 U Black Sturgeon River Black Bay - Hurkett Cove 12-05-2017 1241418 18872 Walleye 1.525 U Black Sturgeon River Black Bay - Hurkett Cove 12-05-2017 1241419 18873 Walleye 2.1 M Black Sturgeon River Black Bay - Hurkett Cove 12-05-2017 1241421 18875 Walleye 1.045 U Black Sturgeon River Black Bay - Hurkett Cove 12-05-2017 1241421 18875 Walleye 1.045 U Black Sturgeon River Black Bay - Hurkett Cove 12-05-2017
124141318867Walleye3.125UBlack Sturgeon RiverBlack Bay - Hurkett Cove12-05-2017124141518869Walleye1.825UBlack Sturgeon RiverBlack Bay - Hurkett Cove12-05-2017124141618870Walleye3.085UBlack Sturgeon RiverBlack Bay - Hurkett Cove12-05-2017124141818872Walleye1.525UBlack Sturgeon RiverBlack Bay - Hurkett Cove12-05-2017124141918873Walleye2.1MBlack Sturgeon RiverBlack Bay - Hurkett Cove12-05-2017124142118875Walleye1.045UBlack Sturgeon RiverBlack Bay - Hurkett Cove12-05-2017
1241415 18869 Walleye 1.825 U Black Sturgeon River Black Bay - Hurkett Cove 12-05-2017 1241416 18870 Walleye 3.085 U Black Sturgeon River Black Bay - Hurkett Cove 12-05-2017 1241418 18872 Walleye 1.525 U Black Sturgeon River Black Bay - Hurkett Cove 12-05-2017 1241419 18873 Walleye 2.1 M Black Sturgeon River Black Bay - Hurkett Cove 12-05-2017 1241421 18875 Walleye 2.1 M Black Sturgeon River Black Bay - Hurkett Cove 12-05-2017 1241421 18875 Walleye 1.045 U Black Sturgeon River Black Bay - Hurkett Cove 12-05-2017
1241416 18870 Walleye 3.085 U Black Sturgeon River Black Bay - Hurkett Cove 12-05-2017 1241418 18872 Walleye 1.525 U Black Sturgeon River Black Bay - Hurkett Cove 12-05-2017 1241419 18873 Walleye 2.1 M Black Sturgeon River Black Bay - Hurkett Cove 12-05-2017 1241421 18875 Walleye 1.045 U Black Sturgeon River Black Bay - Hurkett Cove 12-05-2017
124141818872Walleye1.525UBlack Sturgeon RiverBlack Bay - Hurkett Cove12-05-2017124141918873Walleye2.1MBlack Sturgeon RiverBlack Bay - Hurkett Cove12-05-2017124142118875Walleye1.045UBlack Sturgeon RiverBlack Bay - Hurkett Cove12-05-2017
1241419 18873 Walleye 2.1 M Black Sturgeon River Black Bay - Hurkett Cove 12-05-2017 1241421 18875 Walleye 1.045 U Black Sturgeon River Black Bay - Hurkett Cove 12-05-2017
124142118875Walleye1.045UBlack Sturgeon RiverBlack Bay - Hurkett Cove12-05-2017
1241424 18878 Walleye 1.43 M Black Sturgeon River Black Bay - Hurkett Cove 12-05-2017
124142518879Walleye2.025MBlack Sturgeon RiverBlack Bay - Hurkett Cove12-05-2017
124142618880Walleye1.1UBlack Sturgeon RiverBlack Bay - Hurkett Cove17-05-2016
1241426 18910 Walleye 1.76 M Black Sturgeon River Black Bay - Hurkett Cove 13-05-2016
124145818912Walleye1.745UBlack Sturgeon RiverBlack BayHurkett Cove13-05-2016
124145018912Walkye1.625MBlack Sturgeon RiverBlack BayHurkett Cove13-05-2016124145918913Walkye1.625MBlack Sturgeon RiverBlack Bay - Hurkett Cove13-05-2016
124143718913Walleye1.025MBlack Sturgeon RiverBlack Bay - Hurkett Cove15-05-2016124148918943Walleye1.425UBlack Sturgeon RiverBlack Bay - Hurkett Cove20-05-2016
124146916943Walleye1.425OBlack Sturgeon RiverBlack Bay - Hurkett Cove20-05-2010123203319930Walleye2.405UBlack Sturgeon RiverBlack Bay - Hurkett Cove12-05-2017
1232051 19948 Walleye M Black Sturgeon River Black Bay - Hurkett Cove 25-05-2018 1232053 19950 Walleye M Black Sturgeon Piver Black Bay - Hurkett Cove 25-05-2018
1232053 19950 Walleye M Black Sturgeon River Black Bay - Hurkett Cove 25-05-2018 1222054 10951 Walleye M Black Sturgeon River Black Bay - Hurkett Cove 25-05-2018
1232054 19951 Walleye M Black Sturgeon River Black Bay - Hurkett Cove 25-05-2018 1232066 10963 Walleye M Black Sturgeon River Black Bay - Hurkett Cove 24.05.2018
1232066 19963 Walleye M Black Sturgeon River Black Bay - Hurkett Cove 24-05-2018 1210001 50558 Walleye 8.2 H Black Sturgeon River Black Bay - Hurkett Cove 12.05.2017
1210991 59558 Walleye 8.3 U Black Sturgeon River Black Bay - Hurkett Cove 12-05-2017 1210992 59559 Wollaye 0.0 H Black Sturgeon River Black Bay - Hurkett Cove 12-05-2017
1210992 59559 Walleye 9.9 U Black Sturgeon River Black Bay – Hurkett Cove 12-05-2017 1210992 59559 Walleye 9.9 U Black Sturgeon River Black Bay – Hurkett Cove 12-05-2017
1210993 59560 Walleye 9.6 U Black Sturgeon River Black Bay - Hurkett Cove 12-05-2017 1210993 59560 Walleye 1.24 H Black Sturgeon River Black Bay - Hurkett Cove 12-05-2017
1210995 59562 Walleye 1.21 U Black Sturgeon River Black Bay - Hurkett Cove 12-05-2017

15 of 15

Ecology of FRESHWATER FISH -WILEY-